

# NOTIFICATION TO ATTEND MEETING OF THE CENTRAL AREA COMMITTEE TO BE HELD IN THE COUNCIL CHAMBER, CITY HALL, DAME STREET, DUBLIN 2. ON TUESDAY 8 MAY 2018 AT 10.00 AM

#### **AGENDA**

	TUESDAY 8 MAY 2018				
1	With reference to the minutes of the Central Area Committee meeting held on 10th April, 2018	3 - 8			
2	Questions to the Area Manager	9 - 12			
3	With reference to a presentation - Re imagining Dublin One Laneways				
4	With reference to Part 8 of the Planning and Development Regulations 2001 - Motorway Operation & Control Building, East Wall Road, Dublin 3	13 - 16			
5	With reference to the proposed grant of a licence of Unit G04 of the Markets Area Community Resource Organisation (MACRO) Building, No. 1 Green Street, Dublin 7.	17 - 20			
6	With reference to a proposed exchange of lands at O'Devaney Gardens, Dublin 7 with the ESB.	21 - 24			
7	With reference to the Traffic Advisory Group meeting held on 24th April, 2018.	25 - 48			
8	With further reference to a request for a nomination to the North Inner City Drugs Task Force				
9	With reference to Discretionary Funding				
10	With reference to an update - Public Domain Section	49 - 52			
11	With reference to an update on Housing Matters in the North West and North East Inner City	53 - 66			
12	With reference to an update - North East Inner City Programme	67 - 70			
13	With reference to updates on the following: Central Area Sport, Grangegorman Development and Central Area Age Friendly	71 - 82			
14	With reference to Motions to the Area Manager	83 - 84			



## MINUTES OF THE CENTRAL AREA COMMITTEE MEETING HELD ON TUESDAY 10 APRIL 2018

With reference to the minutes of the Central Area Committee meeting held on 13th March, 2018

ORDER: Agreed.

2 Questions to the Area Manager

ORDER: Noted.

With reference to a presentation by Grangegorman Development Agency

ORDER: Presentation noted.

a With reference to the North Inner City Greening Strategy Phase 1 update

ORDER: Presentation noted.

4 With reference to an update on Constitutional Hill Flats

ORDER: Presentation noted.

With reference to the proposed Addition of 58 Abbey Street Middle, Dublin 1 to the Record of Protected Structures in accordance with Section 54 and 55 of the Planning and Development Act, 2000 (as amended).

ORDER: Agreed. Recommend to City Council.

With reference to the proposed Addition of 4 Meeting House Lane, Dublin 7 to the Record of Protected Structures in accordance with Section 54 and 55 of the Planning and Development Act, 2000 (as amended).

ORDER: Agreed. Recommend to City Council.

With reference to the proposed disposal of Fee Simple in the property known as 3 Ellis Quay, Dublin 7.

ORDER: Agreed. Recommend to City Council.

8 With reference to the minutes of the Traffic Advisory Group held on 27th March, 2018.

ORDER: Reports noted.

### 9 With reference to a request for a nomination to the North Inner City Drugs Task Force

ORDER: Item deferred until the next meeting.

10 With reference to an update - Public Domain Section

ORDER: Report noted.

With reference to an update on Housing Matters in the North West and North East Inner City

ORDER: Report noted.

12 With reference to an update - North East Inner City Programme Office

ORDER: Report noted.

With reference to updates on the following; Central Area Sport, Grangegorman Development and Central Area Age Friendly

ORDER: Reports noted.

14 With reference to Motions to the Area Manager

The following Emergency Motion was tabled.

### Emergency Motion in the name of Councillors Nial Ring, Christy Burke, Ray McAdam, Gaye Fagan

That this Committee recognises the huge contribution of CLG Na Fianna to our neighbouring local communities of Drumcondra, Glasnevin, Mobhí Road etc. and, in recognising this contribution, we further request the Area Manager to write to the Minister for Transport, Tourism and Sport, Shane Ross, urging him to instruct Transport Infrastructure Ireland (TII) to reconsider and abandon the plan to locate the proposed Tunnel Boring Machine (TBM) Depot at CLG Na Fianna, Mobhí Road, Glasnevin for the period of the building of the Dublin Metrolink.

ORDER: Agreed. Letter to be sent to the Minister for Transport, Tourism and Sport.

#### Motion in the name of Councillor Christy Burke

That the Central Area Committee considers the de-tenanting of the apartment block in Sheriff Street (No. 51 – 52 Sheriff Street) and that discussions take place to relocate the crèche in this building.

**ORDER: Report to Councillor.** 

#### Motion in the name of Councillor Gary Gannon

That the Central Area Committee considers using the remainder of the Safer Cities allocation from the discretionary budget 2017, that was unspent, to improve street lighting on the routes into East Wall that are not suitable well lit.

ORDER: Motion fell.

Motion in the name of Councillor Ciaran Cuffe

That the City Architect prepare plans for the construction of a mixed-use development of housing over retail on the Council owned site at the corner of Ryder's Row and Capel Street.

ORDER: Motion deferred until next month.

Councillor Ray McAdam Chairperson Tuesday 10 April 2018

#### **Attendance:**

Members:Members:Members:Ray McAdam (Chairperson)Gaye FaganNial RingEilis Ryan

#### **Officers**

Apologies:
Janice Boylan Ciaran Cuffe Gary Gannon

#### **Non-Members:**

## Motions with Replies Central Area Committee Meeting 10<sup>th</sup> April, 2018

#### Motion in the name of Councillor Christy Burke

That the Central Area Committee considers the de-tenanting of the apartment block in Sheriff Street (No. 51 – 52 Sheriff Street) and that discussions take place to relocate the crèche in this building.

#### Report

The NEIC Area Housing Manager is reviewing the tenancy status at apartment blocks in this area to ascertain any potential that might offer sustainable improvements for the area. The local crèche is one such project that we are endeavouring to assist in sourcing more suitable long term accommodation.

#### Motion in the name of Councillor Gary Gannon

That the Central Area Committee considers using the remainder of the Safer Cities allocation from the discretionary budget 2017, that was unspent, to improve street lighting on the routes into East Wall that are not suitable well lit.

#### Report

This is a matter for the members to agree or otherwise.

#### Motion in the name of Councillor Ciaran Cuffe

That the City Architect prepare plans for the construction of a mixed-use development of housing over retail on the Council owned site at the corner of Ryder's Row and Capel Street.

#### Report

This matter is currently being examined and a report will issue to the Councillor when this is complete.

#### Q1 Councillor Nial Ring

To ask the Chief Executive (details supplied)

#### Q2 Councillor Nial Ring

To ask the Chief Executive (details supplied)

#### Q3 Councillor Nial Ring

To ask the Chief Executive (details supplied)

#### Q4 Councillor Nial Ring

To ask the Chief Executive (details supplied)

#### Q5 Councillor Nial Ring

To ask the Chief Executive (details supplied)

#### Q6 Councillor Nial Ring

To ask the Chief Executive (details supplied)

#### Q7 Councillor Nial Ring

To ask the Chief Executive (details supplied)

#### Q8 Councillor Nial Ring

To ask the Chief Executive (details supplied)

#### Q9 Councillor Nial Ring

To ask the Chief Executive (details supplied)

#### Q10 Councillor Nial Ring

To ask the Chief Executive (details supplied)

#### Q11 Councillor Nial Ring

To ask the Chief Executive (details supplied)

#### Q12 Councillor Ray McAdam

To ask the Chief Executive (details supplied)

#### Q13 Councillor Ray McAdam

To ask the Chief Executive (details supplied)

#### Q14 Councillor Ray McAdam

To ask the Chief Executive (details supplied)

#### Q15 Councillor Ray McAdam

To ask the Chief Executive (details supplied)

#### Q16 Councillor Ray McAdam

To ask the Chief Executive (details supplied)

#### Q17 Councillor Ray McAdam

To ask the Chief Executive (details supplied)

#### Q18 Councillor Ray McAdam

To ask the Chief Executive (details supplied)

#### Q19 Councillor Ray McAdam

To ask the Chief Executive (details supplied)

#### Q20 Councillor Ray McAdam

To ask the Chief Executive (details supplied)

#### Q21 Councillor Ray McAdam

To ask the Chief Executive (details supplied)

#### Q22 Councillor Ray McAdam

To ask the Chief Executive (details supplied)

#### Q23 Councillor Christy Burke

To ask the Chief Executive (details supplied)

#### **Q24** Councillor Christy Burke

To ask the Chief Executive (details supplied)

#### Q25 Councillor Christy Burke

To ask the Chief Executive (details supplied)

#### Q26 Councillor Christy Burke

To ask the Chief Executive (details supplied)

#### Q27 Councillor Christy Burke

To ask the Chief Executive (details supplied)

#### **Q28** Councillor Christy Burke

To ask the Chief Executive (details supplied)

#### **Q29** Councillor Christy Burke

To ask the Chief Executive (details supplied)

#### Q30 Councillor Christy Burke

To ask the Chief Executive (details supplied)

#### Q31 Councillor Christy Burke

To ask the Chief Executive (details supplied)

#### Q32 Councillor Christy Burke

To ask the Chief Executive (details supplied)

#### Q33 Councillor Gary Gannon

To ask the Chief Executive (details supplied)

#### Q34 Councillor Ciaran Cuffe

To ask the Chief Executive (details supplied)

#### Q35 Councillor Ciaran Cuffe

To ask the Chief Executive (details supplied)

#### Q36 Councillor Ciaran Cuffe

To ask the Chief Executive (details supplied)

#### Q37 Councillor Ciaran Cuffe

To ask the Chief Executive (details supplied)

#### Q38 Councillor Ciaran Cuffe

To ask the Chief Executive (details supplied)

#### Q39 Councillor Ciaran Cuffe

To ask the Chief Executive (details supplied)

#### Q40 Councillor Ciaran Cuffe

To ask the Chief Executive (details supplied)

#### Q41 <u>Councillor Ciaran Cuffe</u>

To ask the Chief Executive (details supplied)

#### Q42 <u>Councillor Ciaran Cuffe</u>

To ask the Chief Executive (details supplied)

#### Q43 Councillor Ciaran Cuffe

To ask the Chief Executive (details supplied)



To the Members and Chairperson Of the Central Area Committee

1<sup>st</sup> May, 2018

With reference to Part 8 of the Planning and Development Regulations 2001 Motorway Operation & Control Building, East Wall Road

The proposed Part 8 development was put on public display from 7th March 2018 for a period of 4 weeks. Plans and particulars of the scheme were available for inspection and on display in the Civic Offices, Wood Quay.

The closing date for submissions or observations was Wednesday 25<sup>th</sup> April, 2018.

#### **Sponsoring Dept**

Environment & Engineering Department, Dublin City Council

#### **Proposed Development**

A two storey extension to the existing Tunnel Control Building used for the operation and maintenance of the Dublin Port Tunnel which is owned by Dublin City Council and operated by Transport Infrastructure Ireland.

The expanded building will house the Motorway Operations Control Centre. The extension footprint is approximately 270m2 and it will have a gross floor area of approximately 510m2.

In addition, there will be modifications to the existing internal road layout, parking and landscaping within the site, including the relocation of existing security gates and the incorporation of additional parking spaces to replace existing spaces within the footprint of the extension.

#### **Observations:**

Third Parties: None received

Prescribed Bodies: None received

#### **Interdepartmental Reports**

Drainage Division: No objection and recommends conditions

Roads & Traffic Planning Division: No objection and recommends conditions

#### **Planning Assessment:**

The proposed development comprises of a two storey extension to the existing building with a footprint of 270m2. The rationale for the extension is stated as being to facilitate the increased level of functionality and number of services required for motorway operations. The building combines Motorway Traffic Control Centre, IT infrastructure and ancillary spaces to facilitate the management of the Motorway Operation Services project.

The extension would have a maximum height of approximately 11metres and the external finishes of the flat roof structure would comprise of powered coated panels and fins, glazing, zinc cladding and curtain walling. The materiality of the extension would be in keeping and harmonise with the existing building. The extension would be located approximately 90m from the nearest residential properties which are located on the southern side of East Wall Road.

The extension would be visible on approach from East Wall Road and also from East Road; however it is considered that the extension would not adversely impact on the scale and character of the existing building or would it adversely affect the visual amenities of the area.

It is also proposed to alter the car park area. The footprint of the extension will impact on the existing parking arrangement by removing 4 standard parking spaces and 2 disabled spaces. Replacement of the disabled spaces will be provided in the existing car park. An additional 2 disabled spaces will be provided while 4 standard spaces will be lost to accommodate the 4 disabled spaces to comply with development plan standards. The car park will be extended eastwards into the landscaped area to provide the shortfall.

#### **Appropriate Assessment**

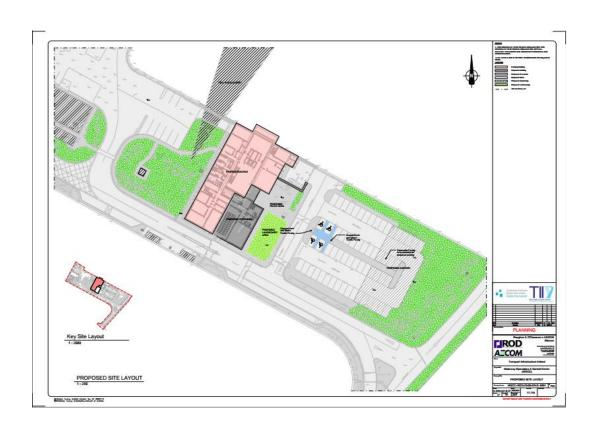
An Appropriate Assessment (AA) screening, undertaken by Roughan & O'Donovan, was prepared in accordance with the requirements of Article 6(3) of the EU Habitats Directive (Directive 92/43/EEC), Regulations 42 and 43 of the Nature Regulations, Part XAB of the Planning and Development Acts, the relevant case law and the precautionary principle. The screening exercise concluded that the project, either individually or in combination with other plans and projects, is not likely to have a significant effect on any Natura 2000 site.

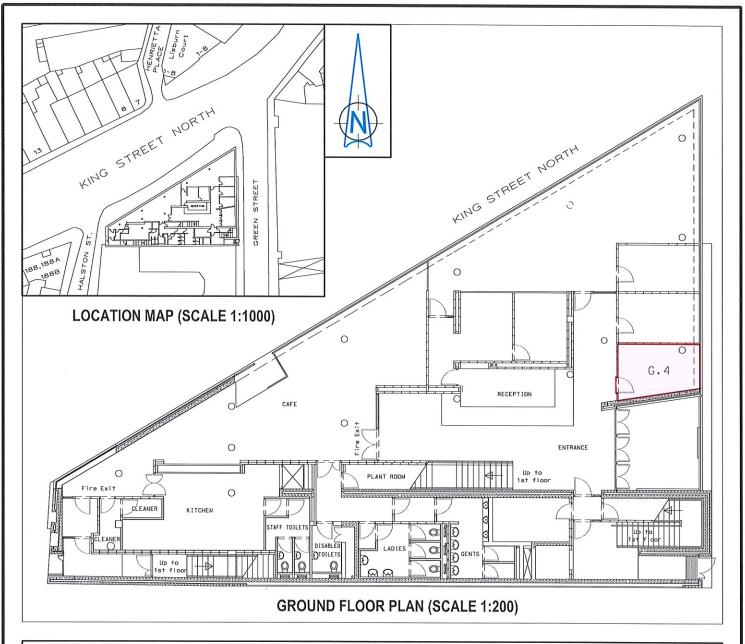
#### Conclusion

It is considered that the development as proposed accords with the policies and objectives contained within the City Development Plan 2016-2022 and with the proper planning and sustainable development of the area. Therefore, it is recommended that the proposed development should proceed subject to the requirements of the respective Divisions.

It is our intention to bring this Part 8 to the City Council for approval.

Karen Kennedy Senior Executive Engineer





# HALSTON STREET / NORTH KING STREET / GREEN STREET - MACRO BUILDING Rooms G.4 (AREA = 11.4 sq metres) Dublin City Council to Safetynet Primary Care CLG GRANT OF LICENCE



Comhairle Cathrach Bhaile Átha Cliath Dublin City Council An Roinn Comhshaoil agus Iompair Rannán Suirbhéireachta agus Léarscáilithe

Environment and Transportation Department Survey and Mapping Division

O.S REF	SCALE
3263-04, 3263-05	1:1000 / 1:200
DATE	SURVEYED / PRODUCED BY
24.04.2018	TJC

JOHN W. FLANAGAN

PhD CEng Eur Ing FIEI FICE CITY ENGINEER

	INDEX No	FOLDER   No	CODE	No DWG	REV
FILE NO	SM-2018-0166-	0204 -	C3 -	001 -	A.dgn

THIS MAP IS CERTIFIED TO BE COMPUTER GENERATED BY
DUBLIN CITY COUNCIL FROM ORDNANCE SURVEY DIGITAL MAPBASE

SURVEY, MAPPING AND RELATED RESEARCH APPROVED

APPROVED

THOMAS CURRAN

ACTING MANAGER LAND SURVEYING & MAPPING
DUBLIN CITY COUNCIL

INDEX No. SM-2018-0166

OSi data: © Ordnance Survey Ireland. All rights reserved. Licence Number 2018/ 23/ CCMA/ Dublin City Council



Property Development Department, Civic Offices.

25<sup>th</sup> April 2018

## To The Chairperson and Members of the Central Area Committee

With reference to the proposed grant of a licence of Unit G04 of the Markets Area Community Resource Organisation (MACRO) Building, No. 1 Green Street, Dublin 7.

MACRO Building Management CLG has recommended that a licence be granted to Safetynet Primary Care CLG for Unit G04 which is shown on Map Index SM2018-0166, at the Markets Area Community Resource Organisation (MACRO) Building, Green Street/North King Street, Dublin 7 for a period of 2 years, subject to the following terms and conditions.

- 1. The proposed licence shall be for a period of 2 years from 1<sup>st</sup> May 2018 subject to a nominal rent of €1 if demanded.
- 2. The proposed licensed area is Unit G04, shown outlined on attached Map Index SM2018- 0166.
- 3. The proposed licence shall be subject to a contribution fee (in respect of the cost of managing the building) of €1,774.80 per annum payable quarterly in advance directly to MACRO Building Management CLG.
- 4. The licensee shall be entitled to use the licensed area during the opening hours of the Markets Area Community Resource Organisation Building which are 8.00am to 10.00pm daily.
- 5. The licensee shall sign a Deed of Renunciation in respect of the licensed area.
- 6. The licensee shall use the licensed area as office space.
- 7. The licence can be terminated by either party on giving the other one months notice in writing.
- 8. The licensee shall be responsible for all outgoings including Rates, waste charges and any water charges which may become payable.
- 9. The licensee shall keep it's part of the premises in good condition and repair during the term of the licence.
- 10. The licensee shall obtain public liability insurance in the amount of €6.5 million and employer's liability insurance in the amount of €13 million and shall indemnify Dublin City Council against any and all claims for compensation, which may arise from their use of the property.
- 11. On termination of the licence, the licensee shall be responsible for the removal of all their materials from the premises.

- 12. The licensee shall not assign, sub-let alienate or part with possession of the subject property whatsoever.
- 13. The licence will be subject to any terms and conditions deemed appropriate by the Council's Law Agent.
- 14. Each party shall be responsible for it's own legal costs.

Paul Clegg

**Executive Manager.** 



Development Department Civic Offices

2/5/2018

To the Chairperson and Members of The Central Area Committee

With reference to a proposed exchange of lands at O'Devaney Gardens, Dublin 7 with the ESB.

The Housing Department are in the process of redeveloping O'Devaney Gardens and in order to facilitate the project it is necessary for the Council to exchange lands with the ESB for the construction of a new substation and the retirement of an existing one as shown on map index number SM-2018-0096.

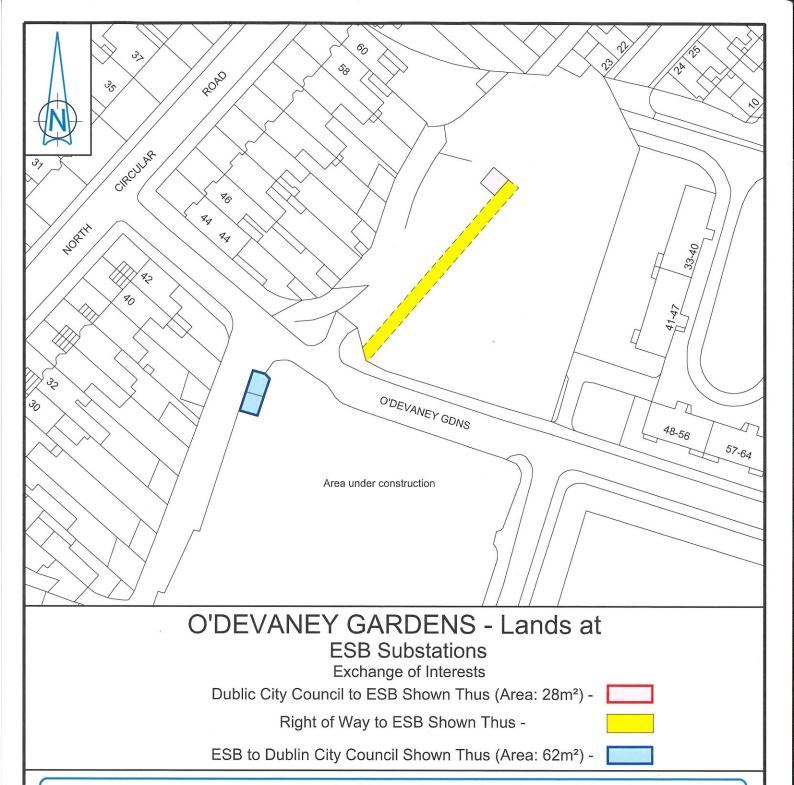
It is proposed to exchange lands with the ESB subject to the following terms and conditions which the Chief Valuer considers fair and reasonable:

- 1. The ESB shall surrender (without fine or premium) the 150 year lease they hold from Dublin City Council in the site, with an area of approximately 62 square metres, coloured blue on the map index number SM-2018-0096.
- 2. The City Council shall transfer to the ESB (without fine or premium), the fee simple interest in the site, with an area of approximately 28 square metres, outlined red and coloured pink on map index number SM-2018-0096.
- 3. The City Council shall grant the ESB a right of way over the area coloured yellow on map index number SM-2018-0096 for the duration that the substation remains at this location.
- 4. Each party shall bear their own legal costs in the transaction.
- 5. There shall be no consideration.

The disposal shall be subject to any such covenants and conditions as the Law Agent in his discretion shall stipulate.

No agreement enforceable at law is created or intended to be created until an exchange of contracts has taken place.

Paul Clegg	<u>2/5/2018</u>
Executive Manager	Date





Comhairle Cathrach Bhaile Átha Cliath **Dublin City Council** 

An Roinn Comhshaoil agus Iompair Rannán Suirbhéireachta agus Léarscáilithe

**Environment and Transportation Department** Survey and Mapping Division

O.S REF SCALE 1:1000 3197-22, 3263-03 SURVEYED / PRODUCED BY DATE 12-03-2018 D.White

Dr JOHN W. FLANAGAN CEng FIEI FICE

**CITY ENGINEER** 

FOLDER CODE DWG No INDEX No FILE NO SM-2018-0096- 0204- C3 - 001 - A.dgn

THIS MAP IS CERTIFIED TO BE COMPUTER GENERATED BY DUBLIN CITY COUNCIL FROM ORDNANCE SURVEY DIGITAL MAPBASE

SURVEY, MAPPING AND RELATED RESEARCH APPROVED

APPROVED

THOMAS CURRAN

ACTING MANAGER LAND SURVEYING & MAPPING

Page 25 LIN CITY COUNCIL OSi data: (C) Ordnance Survey Ireland. All rights reserved. Licence Number 2018 /23/CCMA/ Dublin City Council

INDEX No. SM-2018-0096

# Traffic Service Requests, Status Report at 15/04/2018

#### **Central Area Committee Meeting 08/05/2018**

## **Traffic Advisory Group (TAG) Service Request Statistics**

No. TAG Requests received since previous report	7
Total TAG Requests currently open on Confirm	194

Breakdown of TAG Requests currently open on Confirm

•	Stage 1	10
	Stage 2	132
	Stage 3	7
	Stage 4	31
	Stage 5	14

General traffic service requests not requiring Statutory Orders.

Total NON-TAG Requests currently received and open on Confirm.	220

# age 25

#### **Traffic Advisory Group Status Reports**

Explanation of Stages:

- Stage 1 Set up file, Assignment to Engineer, etc
- Stage 2 Assessment, Site surveys, review statutory orders, etc
- Stage 3 Consultations, with Garda, Dublin Bus, Luas, NTA, Local residents / businesses, etc
- Stage 4 Decision, TAG group, statutory orders, etc
- Stage 5 Implementation, signs, lines, construction, signal changes, certifications, etc

Item	Enguine No	Charanaint	Dood	Tonic	Dogwood Dogovintion	CD Ctatus	Logged data
No.	Enquiry No.	Sharepoint	Road	Topic	Request Description	SR_Status	Logged_date
			CASTLEFORBES	P&D/Permit			
1	7000039		ROAD (C)	Parking	on the road.	1	25/10/2017
				P&D/Permit			
	7000242		CASTLEFORBES	Park (Change	for extension of operational	4	00/44/2047
2	7000242		ROAD (C)	Hours)	hours.	1	08/11/2017
			CHEDIFF CTDEET	D0 D /D0 mmo i+	Request to add permit parking		
3	7000263		SHERIFF STREET UPPER (C)	P&D/Permit Parking	onto this street, currently only Pay & Display	1	08/11/2017
			WELLINGTON		Double yellow lines requested		
			STREET LOWER	Double Yellow	at the rear of Lower Wellington		
4	7001258		(C)	Lines	Street.	1	17/01/2018
П				P&D Parking			
Page 26	7001364		CASTLEFORBES	(Change	Extension of resident permit scheme to 24 Hrs	1	23/01/2018
26	7001304		ROAD (C)	Hours)	Scheme to 24 ms	1	23/01/2018
			CLONLIFFE ROAD	P&D/Permit			
6	7001541		(C)	Parking	Pay & Display & Permit Parking	1	01/02/2018
			OXMANTOWN		on Oxmantown Road and		
7	7001636		ROAD (C)	Traffic Calming	Arbour Hill.	1	09/02/2018
					Double yellow lines at the		
	7002007		SUSANVILLE	Double Yellow	corner of the junction with Clonliffe Road	1	21/02/2019
8	7002087		ROAD (C)	Lines	Extend the hours for Parking	1	21/03/2018
					disc, currently it is (Mon-Fri		
				P&D Parking	8:30-18:30) residents finding it		
			INNISFALLEN	(Change	hard to find parking outside of		
9	7002381		PARADE (C)	Hours)	these hours	1	11/04/2018
				P&D/Permit			
10	7002424		KILLARNEY	Park (Change	On the road	1	12/04/2019
10	7002421		PARADE (C)	Hours)	On the road	1	13/04/2018

Item No.	Enquiry No.	Sharepoint	Road	Topic	Request Description	SR_Status	Logged_date
	• •			•		_	00 _
			CASTLEFORBES		Looking to reduce the taxi rank		
11	7000038		ROAD (C)	P&D Parking	and convert to P&D	2	25/10/2017
					and rescindment of Pay and Display Parking on Sheriff		
					Street Upper at the new access		
			SHERIFF STREET	Double Yellow	road to the Northbank		
12	7000211		UPPER (C)	Lines	apartments.	2	07/11/2017
				P&D/Permit			
			CASTLEFORBES	Park (Extend	expand into existing taxi rank		
13	7000264		ROAD (C)	Area)	as it is not used	2	08/11/2017
			FITZGIBBON LANE	Double Yellow		_	
Page 27	7000433		(C)	Lines	Double yellow lines	2	16/11/2017
je 2					Extend the loading bay		
<b>1</b> 5	7000603		DUBLIN CITY	Loading Pay	operational hours to include Sunday's in the city centre area.	2	27/11/2017
13	7000603		DUBLIN CITY	Loading Bay	·	2	27/11/2017
			MEMORIAL ROAD		Extend cycle lane from  Memorial Road to the Gardiner		
16	7000619		(C)	Cycle Track	Street junction.	2	27/11/2017
10	7000013		MOUNTJOY	Cycle Huck	Street junetion.		27/11/2017
			SQUARE NORTH	Pedestrian	Request for pedestrian crossing		
17	7000734		(C)	Crossing	on park side of Jnctn	2	04/12/2017
			EAST WALL ROAD	Pedestrian	Between the Odeon Point		
18	7000789		(C)	Crossing	Village and the 3 Arena.	2	07/12/2017
					parking prohibition - cars		
			GRANGEGORMAN	Parking	parking at old entrances to DIT		
19	7000847		UPPER (C)	Restrictions	Grangegorman	2	12/12/2017
			MOUNTJOY				
			SQUARE NORTH	Pedestrian		_	
20	7000887		(C)	Crossing	Pedestrian crossing	2	14/12/2017

Item							
No.	Enquiry No.	Sharepoint	Road	Topic	Request Description	SR_Status	Logged_date
21	7001016		OXMANTOWN ROAD (C)	Traffic Calming	Traffic calming measures, such as chicanes or carriageway narrowing.	2	02/01/2018
22	7001017		CHAPEL LANE (C)	No Right Turn	Request for 'no right' turn from Chapel Lane onto Parnell Street.	2	02/01/2018
23	7001051		MOY ELTA ROAD (C)	Speed Ramps	on Fairfield Avenue and Moy Elta Road.	2	04/01/2018
24	7001211		OXMANTOWN ROAD (C)	Traffic Calming	Between 7am-9am and 5pm- 7pm there's a huge amount of traffic	2	12/01/2018
Page 25	7001359		SUMMERHILL (C)	Right Turn Filter (Rescind)	Rescind No right turn from Summerhill onto Gardiner Street (inbound)	2	23/01/2018
26	7001384		NORTH WALL QUAY (C)	Loading Bay	near the M.V Cill Airne floating restaurant	2	24/01/2018
27	7001411		MAYOR STREET UPPER (C)	Disab Park Bay General	Disabled parking spaces at the 3 arena beside the Luas stop.	2	25/01/2018
28	7001428		BERESFORD PLACE (C)	Bus Lane	make left lane out from liberty hall a continuous bus lane.	2	25/01/2018
29	7001442		DRUMCONDRA ROAD LOWER (NW/C)	Right Turn Filter Light	from drumcondra , turning right onto Eccles street.	2	26/01/2018
30	7001454		SUMMERHILL PARADE (C)	Right Turn Filter Light	Right filter light from the Ballybough direction onto the North Circular Road	2	26/01/2018

Item No.	Enquiry No.	Sharepoint	Road	Topic	Request Description	SR_Status	Logged_date
					Request to re-locate Yellow Box		
21	7004772		GARDINER (C)	Velley, Day	adjacent to Dublin Bus Stop No. 1175.	2	24 /02 /2018
31	7001773		STREET UPPER (C)	Yellow Box	1175.	2	21/02/2018
			NORTH WALL	P&D/Permit			
32	7001833		AVENUE	Parking	on the road	2	26/02/2018
					Disbabled parking bay		
					requested outside the Irish		
22	7004030		MOUNT TEMPLE	Disab Park Bay	United National Veterans	2	27/02/2010
33	7001838		ROAD (C)	General	Association.	2	27/02/2018
			GARDINER		S. 11 15 1: 5 20		
34	7001928		STREET MIDDLE	Disab Park Bay General	Disabled Parking Bay outside 38 Father Scully House	2	08/03/2018
	7001928		(C)	General	rather Stully House	2	08/03/2018
Page				Puc Stop	To extend the bus step marking		
2935	7001978		EDEN QUAY (C)	Bus Stop Marking	To extend the bus stop marking on Eden Quay.	2	12/03/2018
			22211 (0)	One-Way	3.1.233.1. Quay.		
				System	and make Granby Lane two-		
36	7002057		GRANBY LANE (C)	(Rescind)	way.	2	16/03/2018
					Relocate one disabled parking		
					bay outside Irish Humans Rights		
27	7002444		CDEEN CEREET (C)	Disab Park Bay	Commission, too close to	2	22/02/2010
37	7002114		GREEN STREET (C)	General	corner	2	22/03/2018
			CHILDCH CTDEET	Dialet True	from Church Street anto King		
38	90044635	SP_8417	CHURCH STREET (C)	Right Turn Filter Light	from Church Street onto King Street North.	2	23/08/2013
30	30044033	31_0417	(0)	Titter Light	Street North.		25/00/2015
			GARDINER PLACE	Pedestrian	at the junction of Mountjoy		
39	90044690	SP_10552	(C)	Crossing	Square West.	2	06/02/2014
			. ,				
			BALLYBOUGH		Request for cycle tracks on		
40	90044732	SP_12019	ROAD (NW/C)	Cycle Track	Philipsburgh Avenue	2	29/04/2014

Item							
No.	Enquiry No.	Sharepoint	Road	Topic	Request Description	SR_Status	Logged_date
41	90044737	SP_12066	CHURCH ROAD (C)	Traffic Calming	Request for measures to reduce speeds and levels of traffic	2	01/05/2014
42	90044818	SP_14057	GARDINER STREET UPPER (C)	Cycle Track	Cycle track very narrow	2	15/09/2014
43	90044824	SP_14177	SAMUEL BECKETT BRIDGE (C/SE)	Cycle Track	Pedestrian and cycle facilities on and at Samuel Beckett Bridge.	2	19/09/2014
44	90044840	SP_14523	NORTH STRAND ROAD (C)	Cycle Track	Upgrade of cycle lane at above, particularly in front of Costcutters (Old Cinema).	2	09/10/2014
Page 45	90044885	SP_15252	SAMUEL BECKETT BRIDGE (C/SE)	Yield Sign	on the cycle lanes at Samuel Beckett Bridge.	2	13/11/2014
30 46	90045072	SP_17432	WELLINGTON STREET UPPER (C)	Traffic Calming	on the road.	2	07/04/2015
47	90045099	SP_17696	MONTPELIER PARK (C)	Children Crossing Sign	at the entrance to Montpelier Park	2	20/04/2015
48	90045118	SP_17850	BALLYBOUGH ROAD (NW/C)	No Right Turn	from Ballybough Road onto Clonmore Road during evening peak.	2	27/04/2015
49	90045124	SP_17946	WESTERN WAY (C)	Pedestrian Crossing	Request for a pedestrian crossing to be installed on Western Way.	2	05/05/2015
50	90045139	SP_18035	RAILWAY STREET (C)	Speed Ramps	on the street, including at the entrance to The Forge complex.	2	08/05/2015

Itom							
Item No.	Enquiry No.	Sharepoint	Road	Topic	Request Description	SR_Status	Logged_date
51	90045141	SP_18061	CLONLIFFE AVENUE (C)	Speed Ramps	on the road.	2	11/05/2015
52	90045181	SP_18475	COMMONS STREET (C)	P&D/Permit Parking (Rescind)	on Commons Street.	2	03/06/2015
53	90045219	SP_18807	STONEYBATTER (C)	Pedestrian Crossing	Pedestrian crossing for junction of Stoneybatter, Brunswick St North & Arbour Hill.	2	22/06/2015
54	90045237	SP_18950	QUARRY ROAD (NW)	Pedestrian Crossing	in the vicinity of the bingo hall.	2	30/06/2015
Page 35	90045273	SP_19199	BRUNSWICK STREET NORTH (C)	Pedestrian Crossing	at the junction of Stoneybatter, crossing from Walsh's Pub to Centra.	2	17/07/2015
56	90045295	SP_19387	MONTPELIER HILL (C)	Traffic Calming	concerns about speeding cars, request for ramps & / or signage	2	28/07/2015
57	90045304	SP_19510	ORIEL STREET LOWER (C)	Traffic Calming	on the roads.	2	05/08/2015
58	90045305	SP_19511	ORIEL STREET LOWER (C)	Double Yellow Lines	on the road.	2	05/08/2015
59	90045366	SP_19993	GOLDSMITH STREET (C)	Speed Ramps	Request for ramps on above road	2	07/09/2015
60	90045383	SP_20114	MOORE STREET (C)	One-Way System	To make Moore Street and O'Rahilly Parade one way from Parnell Street.	2	14/09/2015

Item							
No.	Enquiry No.	Sharepoint	Road	Topic	Request Description	SR_Status	Logged_date
61	90045442	SP_20461	NORTH CIRCULAR ROAD (NW/C)	Buildout	North Circular Rd Stop 812 can it be built out to allow buses access passengers kerbside.	2	29/09/2015
62	90045443	SP_20462	MONTPELIER GARDENS (C)	Traffic Lights (new)	For buses coming out from O Devaney Gardens turning right onto Infirmary Rd.	2	29/09/2015
63	90045496	SP_20841	CHURCH ROAD (C)	Bus Stop Marking	No bus stop road markings at two locations on this road.	2	16/10/2015
64	90045498	SP_20848	PARKGATE STREET (NW/C)	Loading Bay	Outside 25 Parkgate Street.	2	16/10/2015
Page 32	90045535	SP_21060	GREEK STREET (C)	Electric Car Bay	Provision of Electric Only Vehicle Bays.	2	28/10/2015
66	90045572	SP_27628	SAINT MOBHI ROAD (NW)	Pedestrian Crossing	at the entrance to new college (Whitehall College) or in the interm a zebra crossing.	2	06/11/2015
67	90045585	SP_27715	ECCLES STREET (C)	No Right Turn	From Eccles Street onto Dorset Street Upper.	2	10/11/2015
68	90045663	SP_28198	GRANGEGORMAN LOWER (C)	Traffic Calming	at Educate Together School	2	01/12/2015
69	90045666	SP_28239	AUGHRIM STREET (C)	Traffic Calming	at Aughrim Court	2	02/12/2015
70	90045677	SP_28306	HALSTON STREET (C)	3.5 Tonne Limit	on Halston Street.	2	04/12/2015

14							
Item No.	Enquiry No.	Sharepoint	Road	Topic	Request Description	SR_Status	Logged_date
			DADKCATE		and rescindment of Yield Sign on Parkgate Street at the		
71	90045711	SP_28482	PARKGATE STREET (NW/C)	Stop Sign	junction of St. John's Road West.	2	11/12/2015
72	90045718	SP_28531	SHERIFF STREET LOWER (C)	Traffic Calming	on the stretch from Noctors Pub to the Church.	2	16/12/2015
73	90045850	SP_29411	CLONLIFFE ROAD (C)	3.5 Tonne Limit	Request for HGV restrictions on above road	2	09/02/2016
74	90045877	SP_29658	MONTPELIER HILL (C)	Speed Ramps (Rescind)	at narrow section of Montpelier Hill	2	12/02/2016
Page 33	90045909	SP_29920	NORTH CIRCULAR ROAD (NW/C)	Clearway (Amend Hours)	extend clearway hours to 07.00-19.00 .	2	25/02/2016
76	90045955	SP_30239	KILLARNEY PARADE (C)	Double Yellow Lines (Extend)	and rescindment of Pay and Display and Permit Parking from the junction of Muckross Parade to the junction of North Circular Road.	2	11/03/2016
70	30043333	31_30233	BACHELORS	Coach Parking	request to move coach stop to other side of O'Connell St as stopped coaches cause bottle		11/03/2010
77	90045978	SP_30342	WALK (C)	(Rescind)  Bus Lane	neck of traffic request to have different approach to bus lane times to allow greater movement of	2	16/03/2016
78	90045979	SP_30343	BACHELORS WALK (C)	(Change of hours)	traffic & therefore less carbon emissions	2	16/03/2016
79	90046018	SP 30587	CUMBERLAND STREET NORTH (C)	Pedestrian	at Avondale House.	2	06/04/2016
13	30040010	Jr_JUJ0/	(0)	Crossing	at Avolludie House.	2	00/04/2010

Item No.	Enquiry No.	Sharepoint	Road	Topic	Request Description	SR_Status	Logged_date
			PARKGATE		On Parkgate Street at the junction of St. John's Road		
80	90046026	SP_30659	STREET (NW/C)	Traffic Calming	West.	2	08/04/2016
81	90046076	SP_30935	MOUNTJOY SQUARE EAST (C)	Traffic Calming	at the junction of Fitzgibbon Street and Belvedere Place.	2	21/04/2016
82	90046097	SP_31070	RATHDOWN ROAD (C)	3.5 Tonne Limit	on the road.	2	27/04/2016
83	90046098	SP_31071	GRANGEGORMAN LOWER (C)	3.5 Tonne Limit	on the road.	2	27/04/2016
Page 3	90046130	SP_31215	AVONDALE AVENUE (C)	Stop Sign	for Allen Tce and the Burrow which lead onto Phibsborough.	2	09/05/2016
3 <b>4</b> 85	90046145	SP_31282	RATHDOWN ROAD (C)	Speed Ramps	Additional speed bump between 60 & 70 Rathdown Rd.	2	11/05/2016
86	90046152	SP_31335	ORIEL STREET UPPER (C)	Speed Ramps	above junction	2	13/05/2016
87	90046161	SP_31384	DORSET STREET LOWER (C)	Double Yellow Lines (Extend)	at rear of number 13-15	2	17/05/2016
00	00046354	CD 22247	GRANGEGORMAN	Traffic Lights	for cyclists at junction of George's Lane, Brunswick St	2	22/06/2016
88	90046254	SP_32217 SP_32574	LOWER (C)  CHARLEVILLE  AVENUE (C)	(new)  Children  Crossing Sign	North & George's Lane.  Additional sign at western end of street	2	23/06/2016 07/07/2016

Item No.	Enquiry No.	Sharepoint	Road	Topic	Request Description	SR_Status	Logged_date
						-	33 =
				Loading Bay	Extend recently installed		
90	90046370	SP_33152	MARY'S LANE (C)	(Extend)	loading bay	2	08/08/2016
				Disab Park Bay	request for two disabled	_	
91	90046436	SP_33668	FOLEY STREET (C)	General	parking bays	2	08/09/2016
					Request to re-locate the		
			NORTH WALL	Disab Park Bay	disabled bay away from the EV point and install Electric Car		
92	90046459	SP_33780	QUAY (C)	Gen (Rescind)	Charge bay.	2	14/09/2016
32	30040433	31_33700	ζο/τι (ε)	Gen (nesema)	Into the IPS building at the		14/03/2010
					junction of North Circular Road		
					with Berkeley Road.		
ס							
ag			NORTH CIRCULAR				
Page 35	90046483	SP_33922	ROAD (NW/C)	Yellow Box		2	20/09/2016
01					and provision of pay and		
			FCCLEC CTREET	Bus Stop	display and permit parking or		
94	90046494	SP 33974	ECCLES STREET	Marking (Rescind)	disabled parking bays in the vicinity of No. 56/57.	า	22/09/2016
94	90040494	3P_33974	(C)	(Rescinu)	and rescindment of bus cage	2	22/09/2016
					marking at Nos. 5-9.		
			BACHELORS				
95	90046496	SP_33983	WALK (C)	Loading Bay		2	23/09/2016
					Request locations of loading		
				Loading Bay	bay and nearby P&D parking be		
96	90046655	SP_34845	FOLEY STREET (C)	(Rescind)	swapped	2	07/11/2016
					speed ramps or other		
			CASTLEFORBES		solution to prevent trucks		
97	90046753	SP_35414	ROAD (C)	Traffic Calming	speeding.	2	09/12/2016
					from lane on northern side of		
			SAINT MARY'S		Black Church (St Mary's Place		
98	90047309	SP_36163	PLACE NORTH (C)	No Left Turn	North) onto Mountjoy	2	24/01/2017

Item							
No.	<b>Enquiry No.</b>	Sharepoint	Road	Topic	Request Description	SR_Status	Logged_date
					Street. Gardai report numerous collisions.		
99	90047635	SP_36490	GRANGEGORMAN LOWER (C)	3.5 Tonne Limit	on the road.	2	10/02/2017
100	90047878	SP_36735	MOUNTJOY SQUARE NORTH (C)	Pedestrian Crossing	at the junction of Mountjoy Square North and Gardiner Street Upper.	2	28/02/2017
101	90047921	SP_36779	MORNING STAR AVENUE (C)	No Parking	request DYLs be extended to align with solid white line.	2	02/03/2017
Page 302	90048038	SP_36897	AMIENS STREET (C)	Bus Lane (Change of hours)	Extend outbound operational hours from 16:00 - 19:00 to 14:00 - 19:00.	2	09/03/2017
103	90048125	SP_36984	NEW WAPPING STREET (C)	No Right Turn (Except Buses)	between 7-10am, southbound on New Wapping Street onto North Wall Quay.	2	13/03/2017
104	90048126	SP_36985	NORTH WALL QUAY (C)	Bus Lane	Extension of inbound bus lane on North Wall Quay to the junction of North Wall Quay/New Wapping Street.	2	13/03/2017
105	90048150	SP_37010	RUSSELL AVENUE (C)	Loading Bay	at Russell House, No. 79.	2	14/03/2017
106	90048322	SP_37185	RAILWAY STREET (C)	Double Yellow Lines	on the street	2	24/03/2017
107	90048336	SP_37199	EDEN QUAY (C)	Disab Park Bay General	Request to review and re- locate the bay on Eden Quay.	2	27/03/2017

Item No.	Enquiry No.	Sharepoint	Road	Topic	Request Description	SR_Status	Logged_date
100	00040402	CD 27205	NORTH WALL	C. d. T. d	To see the second also see	2	02/04/2017
108	90048432	SP_37295	QUAY (C)	Cycle Track	To review the cycle lanes. requests replacement of bus	2	03/04/2017
					parking bay near above		
					junction with dyls		
100	00040424	CD 27207	CASTLEFORBES	Coach Parking		2	02/04/2017
109	90048434	SP_37297	ROAD (C)	(Rescind)	request for loading bay	2	03/04/2017
					near/outside 12/20 East Wall,		
					GK Tool Hire.		
110	90048456	SP 37319	EAST ROAD (C)	Loading Bay		2	04/04/2017
	30040430	31_37313	Ensi None (c)	Louding Buy			04/04/2017
Pag			MERCHANTS		Request for additional ramps at		
Page <sup>13</sup> 7	90048481	SP_37344	ROAD (C)	Speed Ramps	this location.	2	04/04/2017
7							
112	00049572	CD 27425	TEMPLE LANE	Coood Domos	on the road.	2	07/04/2017
112	90048572	SP_37435	NORTH (C)	Speed Ramps	and replacement with pay and	2	07/04/2017
					display parking outside Ulysees		
					House and relocation of the		
113	90048754	SP_37622	FOLEY STREET (C)	Loading Bay (Rescind)	loading bay further east in the direction of Amiens Street.	2	24/04/2017
113	300 1073 1	31 _37 022	10221 311(2)	(nesema)	at the junction of		2 1/0 1/2017
			GRANGEGORMAN	School	Grangegorman Lower /		
114	90048913	SP_37782	LOWER (C)	Warden	Stanhope Street.	2	02/05/2017
					designate Pay and Display		
115	00040034	CD 27004	CASTLEFORBES	P&D/Permit	Parking to Pay and Display and	2	04/05/2017
115	90048934	SP_37804	ROAD (C)	Parking	Permit Parking.	2	04/05/2017
			GEORGE'S LANE				
116	90048988	SP_37859	(C)	P&D Parking	P&D parking or other solution.	2	05/05/2017

Item No.	Enquiry No.	Sharepoint	Road	Topic	Request Description	SR_Status	Logged_date
117	90049014	SP_37885	GRANGEGORMAN LOWER (C)	Pedestrian Crossing	at entrance to Grangegorman campus.	2	08/05/2017
117	30043014	31_37883	LOWER (C)	Crossing	campus.	2	08/03/2017
			EAST WALL ROAD	Yellow Box			
118	90049107	SP_37979	(C)	(Extend)	at the junction of Church Road.	2	10/05/2017
					Request to move bus cage		
					marking outside Bus Aras as it is too close to the taxi rank		
				Bus Stop	making it difficult for taxis to		
				Marking	exit when buses are parked		
119	90049217	SP_38090	STORE STREET (C)	(Rescind)	here.	2	18/05/2017
					December 1 for the control of the discontinuous		
P ည ည မ	90049284	SP 38159	EAST ROAD (C)	Loading Bay	Request for temporary loading bay outside Gala shop, East Rd	2	19/05/2017
<u>Б</u>	300.020.	000200	27.01.1107.12 (0)	P&D/Permit			25, 65, 262.
38			ANNE STREET	Park (Change	Change back to original hours,		
121	90049387	SP_38263	NORTH (C)	Hours)	Monday-Friday	2	24/05/2017
			_				
122	90049438	SP_38314	SAINT MARY'S ROAD (C)	Speed Ramps	on the road.	2	25/05/2017
122	30043438	31_36314	NOAD (C)	Speed Namps	Traffic calming for Clonliffe	2	23/03/2017
			CLONLIFFE ROAD		Road.		
123	90049519	SP_38395	(C)	Traffic Calming		2	30/05/2017
					request for additional parking		
					restrictions - DYLs both sides, extend hours of the SYL (access		
					laneway to rear of 35 Royal		
124	90049639	SP_38516	KELLY'S LANE (C)	No Parking	Canal Bank).	2	06/06/2017
425	00040505	CD 20552	CLONLIFFE ROAD	- · · · ·	request for traffic calming	•	07/06/2017
125	90049682	SP_38559	(C)	Traffic Calming	measures Clonliffe Rd	2	07/06/2017

Item							
No.	Enquiry No.	Sharepoint	Road	Topic	Request Description	SR_Status	Logged_date
126	90050344	SP_39239	SHERIFF STREET LOWER (C)	Cycle Track request for cycle lane		2	19/07/2017
127	90050702	SP_39600	CHURCH STREET (C)	Right Turn Filter Light	Review Filter Lights at the junction of Church Street and North King Street.	2	09/08/2017
128	90050703	SP_39601	BERESFORD STREET (C)	No Right Turn	From Beresford onto North King St	2	09/08/2017
129	90050770	SP_39668	TEMPLE STREET WEST (C)	3.5 Tonne Limit	following incidents with bin trucks	2	11/08/2017
Page <sup>33</sup> 9	90050970	SP_39871	CATHEDRAL STREET (C)	Double Yellow Lines (Extend)	closer to junction with O' Connell Street	2	23/08/2017
131	90051181	SP_40082	HALLIDAY SQUARE (C)	Double Yellow Lines (Extend)	extend around bend as you enter Halliday from Oxmantown Rd	2	05/09/2017
132	90051219	SP_40121	NORTH LOTTS (C)	No Parking	on the road	2	06/09/2017
133	90051274	SP_40176	CHURCH AVENUE (SE)	Pedestrian Crossing	at the junction of Chruch Avenue and Rathmines Road Upper.	2	08/09/2017
134	90051324	SP_40227	BENBURB STREET (C)	Double Yellow Lines	on the corner across from Wuff Restaurant at junction of Blackhall Place.	2	12/09/2017
135	90051441	SP_40349	GRANGEGORMAN LOWER (C)	School Warden Crossing Box	2 boxes on Grangegorman Lower at Kirwan St and Stanhope St junctions.	2	19/09/2017

Item							
No.	Enquiry No.	Sharepoint	Road	Topic	Request Description	SR_Status	Logged_date
			DRUMCONDRA ROAD LOWER		inbound towards city centre. Drumcondra Rd towards Dorset		
136	90051534	SP_40443	(NW/C)	Cycle Track	Street	2	25/09/2017
137	90051544	SP_40453	CUSTOM HOUSE QUAY (C)	Bus Lane	heading eastbound onto North Wall Quay.	2	26/09/2017
138	90051617	SP_40527	ANNESLEY PLACE (C)	Pedestrian Crossing	at the junction of Poplar Row.	2	29/09/2017
139	90051648	SP_40558	SAINT MARY'S ROAD (C)	Children Crossing Sign	on the road.	2	03/10/2017
Page 140	90051727	SP_40641	GEORGE'S LANE (C)	Loading Bay	looking for loading bay during weekdays	2	05/10/2017
141	90051732	SP_40646	MANOR PLACE (C)	Speed Ramps	along the street to replace existing speed cushions.	2	05/10/2017
142	90051980	SP_40894	EAST ROAD (C)	Double Yellow Lines (Extend)	Extension of DYLs from outside Gala shop right up to the bus stop	2	19/10/2017
143	7001147		O'CONNELL AVENUE (C)	P&D/Permit Park (Change Hours)	Extension of operational hours to include Saturday.	3	09/01/2018
144	90045540	SP 21086	PORTLAND PLACE (C)	P&D/Permit Parking	MAP REQUIRED FORM ENGINEER FOR BALLOT.on the road.	3	29/10/2015
145	90047286	SP_36140	SAINT PATRICK'S TERRACE (C)	P&D/Permit Parking	on the road.	3	23/01/2017

Item							
No.	Enquiry No.	Sharepoint	Road	Topic	Request Description	SR_Status	Logged_date
					Introduction of a Scheme on		
			BAYVIEW	P&D/Permit	Bayview Avenue, North Strand.		
146	90049596	SP_38472	AVENUE (C)	Parking	Ballot	3	01/06/2017
				P&D/Permit			
1.47	00050300	CD 20102	BLACKHALL PLACE	Park (Change	Extension of the operational	2	47/07/2047
147	90050298	SP_39193	(C)	Hours)	hours.	3	17/07/2017
			DRUMCONDRA	000/0000	144 D DEGUUDED 50D		
148	90050527	SP_39425	ROAD LOWER (NW/C)	P&D/Permit Parking	MAP REQUIRED FOR BALLOT.outside Nos. 45-55.	3	28/07/2017
140	30030327	31_33423	(1444/6)		DALLOT.OUISIDE NOS. 45 55.	<u> </u>	20/07/2017
			FONTENOY	P&D/Permit Park (Change	For extension of hours		
149	90051672	SP 40584	STREET (C)	Hours)	to include Saturdays.	3	03/10/2017
		_	- (-/		,		
<sup>o</sup> ag			BERKELEY				
0 Page <sup>1</sup> 41	7000293		AVENUE (C)	No Parking	Both sides of laneway	4	09/11/2017
			ORIEL STREET	Double Yellow			
151	7000299		LOWER (C)	Lines	near JCD workshop	4	09/11/2017
			CALEDON ROAD	Disab Park Bay			
152	7000301	SP_40084	(C)	Residential	outside No. 128.	4	09/11/2017
					on Bolton Street at the junction		
152	7000506		BOLTON STREET	Valley, Dev	of Henrietta Street, on both	4	22/11/2017
153	7000506		(C)	Yellow Box	sides of the road.	4	22/11/2017
			CAINT DDICIDIC	Disab Dayle Day			
154	7000716		SAINT BRIGID'S AVENUE (C)	Disab Park Bay Resid (Rescind)	rescind disabled bay outside No. 9.	4	01/12/2017
154	, 000, 10		,,,,,,,,,,,,,,,,,,,,,,,,,,,,,,,,,,,,,,,	TAG General	remove slip lane as large	т	31,12,2017
			PARNELL STREET	Engineer	vehicles cannot make turn onto		
155	7000858		(C)	Query	Gardiner St	4	12/12/2017

Item							
No.	Enquiry No.	Sharepoint	Road	Topic	Request Description	SR_Status	Logged_date
					request for double yellow lines		
			MOLAND PLACE	Double Yellow	in place of the existing single		
156	7000931		(C)	Lines	yellow line.	4	18/12/2017
			FITTOIRRON				
157	7001062		FITZGIBBON STREET (C)	Yellow Box	at the junction of Fitzgibbon Lane.	4	04/01/2018
137	7001002		STREET (C)	Tellow Box	Lane.	4	04/01/2018
			PARNELL STREET		at the junction of Dominick		
158	7001105		(C)	Yellow Box	Street Lower.	4	08/01/2018
			PARNELL STREET				
159	7001279		(C)	Yellow Box	at the junction of Moore Street.	4	18/01/2018
Page 42			SAINT PATRICK'S	Disab Park Bay			
ल160 <del>4</del>	7001556		TERRACE (C)	Residential	Outside No. 5.	4	05/02/2018
2							
161	7001658		NORTH CIRCULAR ROAD (NW/C)	Yellow Box	Yellow box at the junction with O'Devaney Gardens	4	12/02/2018
101	7001038		• • •	Tellow Box	O Devalley dardells	4	12/02/2018
			DOMINICK STREET LOWER				
162	7001862		(C)	Yellow Box	At junction with Parnell Street	4	28/02/2018
			, ,		,		
			RUSSELL AVENUE	Parking			
163	7002248		(C)	Restrictions	access to the road blocked.	4	29/03/2018
			WESTERN WAY	P&D/Permit	rescind coach parking and		
164	7002415		(C)	Parking	install P&D/P	4	12/04/2018
165	90045033	SD 16060	BOLTON STREET	Pedestrian	At the junction of Bolton Street/Henrietta Street.	1	27/02/2015
102	90045053	SP_16960	(C)	Crossing	Street/ neimetta Street.	4	27/02/2015

Item							
No.	Enquiry No.	Sharepoint	Road	Topic	Request Description	SR_Status	Logged_date
			ELIZABETH	P&D/Permit			
166	90045941	SP_30127	STREET (C)	Parking	on the road. Ballot results	4	07/03/2016
			PARNELL SQUARE	Double Yellow	to extend by 10 metres or more northwards the existing DYL's outside approx No.36		
167	90046229	SP_32021	WEST (C)	Lines (Extend)		4	16/06/2016
168	90046443	SP_33700	HALSTON STREET (C)	Stop Sign	Request for a stop sign to be re-located nearer the junction.	4	12/09/2016
9 Page 43	90046692	SP 35152	NORTH STRAND ROAD (C)	Pedestrian Crossing	across Ossory Road at North Strand Road junction and across North Strand Road north of the junction with Ossory Road.	4	18/11/2016
<u>6</u>	30040032	31 _33132	NOAD (C)	Crossing	Noud.	<del>-</del>	10/11/2010
3			KILLARNEY	Disab Park Bay			
170	90047174	SP_36026	AVENUE (C)	Residential	outside No. 3.	4	18/01/2017
171	90048477	SP_37340	BACHELORS WALK (C)	Disab Park Bay General	Request for additional disabled parking bay.	4	04/04/2017
172	90048740	SP_37607	FAITH AVENUE (C)	Disab Park Bay Residential	outside No. 18.	4	20/04/2017
173	90050263	SP_39157	NORTH GREAT GEORGE'S STREET (C)	P&D/Permit Park (Change Hours)	for extension of the operational hours.	4	13/07/2017
174	90050450	SP_39347	NELSON STREET	Disab Park Bay General	outside Catherine McAuley Centre, No. 21. Pay and Display and Permit Parking will have to be rescinded.	4	24/07/2017
1/4	3003U43U	Jr_3934/	(C)	General	ne resultueu.	4	24/07/2017

Item							
No.	Enquiry No.	Sharepoint	Road	Topic	Request Description	SR_Status	Logged_date
				-			
			CLONLIFFE ROAD		at the junction of Clonliffe Road		
175	90050927	SP_39827	(C)	Yellow Box	andTolka Road.	4	22/08/2017
					on the road. Requesting		
			CASTLEFORBES	3.5 Tonne	30km/hr speed limit can this be		
176	90051392	SP_40296	ROAD (C)	Limit	considered?	4	14/09/2017
177	00054433	CD 40240	CHURCH ROAD	Disab Park Bay	Outside No. 24	4	10/00/2017
177	90051433	SP_40340	(C)	Resid (Rescind)	Outside No. 21.  Request to rescind 'No Left	4	18/09/2017
					Turn' and provide 'No Left Turn'		
					except buses, from North Wall		
			NORTH WALL	No Left Turn -	Quay onto Samuel Beckett		
<del>-1</del> 78	90051543	SP_40452	QUAY (C)	Except Buses	Bridge.	4	26/09/2017
ag		_	, ,	·			
e 4			RUSSELL AVENUE	Disab Park Bay			
178 Page 44 179	90051699	SP_40612	(C)	Residential	outside No. 42.	4	04/10/2017
		_			safety concerns re location of		
					ped crossing at junction of		
				Pedestrian	Marlborough St - need crossing		
180	90051800	SP_40714	EDEN QUAY (C)	Crossing	on Eastern arm of Eden Quay.	4	10/10/2017
					On the north side of the		
					junction between Moore Lane		
181	7000300		MOORE LANE (C)	No Entry	and O'Rahilly Parade.	5	09/11/2017
					Yellow box to stop traffic		
			PARNELL STREET		blocking the right turn coming out of King's Inn towards Capel		
182	7001003		(C)	Yellow Box	Street	5	22/12/2017
102	7001003		(0)	I CHOW DOX		<u> </u>	22/12/201/
			CAINT IOCEDIAC		From St. Joseph's Road onto		
183	90044976	SP_16512	SAINT JOSEPH'S ROAD (C)	No Right Turn	Prussia Street, during morning peak.	5	04/02/2015
102	JUU443/0	3L_10217	NOAD (C)	וזיט הוצוונ ועווו	реак.	3	04/02/2013

Item No.	Enquiry No.	Sharepoint	Road	Topic	Request Description	SR_Status	Logged_date
					from Sheriff Street Upper onto		
404	00045570	CD 27C00	SHERIFF STREET	No. 1 of t	Abercorn Road, during peak	-	06/44/2045
184	90045570	SP_27609	UPPER (C)	No Left Turn	hours.	5	06/11/2015
			HAMMOND LANE		Stop sign for Hammond Lane,		
185	90045620	SP 27911	(C)	Stop Sign	at junction with Lincoln Lane.	5	19/11/2015
	300.0020	0	(0)				
			PARNELL STREET		or other safety measures at the		
186	90045742	SP_28741	(C)	Yellow Box	junction of Hill Street.	5	11/01/2016
			RUTLAND STREET	Disab Park Bay	outside the old Rutland Street		
187	90045837	SP_29357	LOWER (C)	General	School.	5	05/02/2016
Ρχ					rear of 11 Parnell Sq East.		
age <sup>1</sup>	00046500	60.04400	RUTLAND PLACE	Double Yellow	Either side of shutters - building	_	10/10/2016
Page <sup>1</sup> 88	90046598	SP_34498	(C)	Lines	adjacent to PO depot	5	19/10/2016
			WOLFF TONE	De de des	A STATE OF THE STA		
189	90048777	SP 37645	WOLFE TONE STREET (C)	Pedestrian Crossing	across Wolfe Tone Street at junction with Mary Street.	5	24/04/2017
103	300 10777	51_575.5	311121 (6)	Crossing	so that right-turning buses can		21/01/2017
			BACHELORS	Yellow Box	change lanes more effectively		
190	90049203	SP_38076	WALK (C)	(Extend)	and not block traffic	5	17/05/2017
				TAG General			
			FRENCHMAN'S	Engineer	Parking restrictions and road		
191	90049332	SP_38207	LANE (C)	Query	markings for the lane.	5	22/05/2017
				TAG General			
			MOUNTJOY	Engineer	measures to prevent trucks		
192	90049947	SP_38831	STREET (C)	Query	clipping side of building	5	21/06/2017
			CUMBERLAND		Change No Parking Except Coaches to No Parking Except		
			STREET NORTH	Bus Stop	Buses Drop Off Pick Up Only to		
193	90050448	SP_39345	(C)	Marking	match bus cage/road marking	5	24/07/2017

Item No.	Enquiry No.	Sharepoint	Road	Topic	Request Description	SR Status	Logged_date
194	90051963	SP_40877	DUBLIN CITY	TAG General Engineer Query	New Street North Lotts double yellow lines and No Straight Ahead Signs.	5	18/10/2017

Item	Confirm Ref	S/Point Ref	Request	Road	Post- Code	Topic	Central Area May Agenda 08/05/18 (TAG Date: Request Description	Request by	Date Rec'd	TAG Result	TAG Comments	sec
1	7001105	ne.	Box	STREET (C)	Dublin 1	Yellow Box	at the junction of	Member of the Public	08/01/2018	Recommende d	It is recommended to install a yellow box at the Parnell St. / Dominick St. Lwr. junction to facilitate turning vehicles. Stat: Install a Yellow Box on east bound lane on Parnell Street, at the Parnell Street / Dominick Street Lower junction. Yellow Box approx. 7 x 3 m.	0
2	7001658		Box	NORTH CIRCULAR ROAD (NW/C)		Yellow Box	Yellow box at the junction with O'Devaney Gardens	Councillor	12/02/2018	Recommende d	It is recommended to install a Yellow Box at the North Circular Road / O'Devaney Gardens junction to facilitate vehicles turning onto North Circular Road. Stat: Install a Yellow Box at the North Circular Road / O'Devaney Gardens junction. Yellow Box approx. 7 x 5 m.	0
3	7002248		Yellow Lines	AVENUE (C)	Dublin 3	Restricti	blocked.	Member of the Public	29/03/2018	Not Recommende d	The request is not recommended for the following reason(s): Dublin City Council's current position is to not introduce parking restrictions where restrictions are already covered under the law, as this would lead to a proliferation of same and additional expense due to maintenance, etc.  Under Section 36 paragraph (2) (i) of the ROAD TRAFFIC (TRAFFIC AND PARKING) REGULATIONS, 1997; Prohibitions on Parking; 'A vehicle shall not be parked on a footway, a grass margin or a median strip.'  Under Section 36 paragraph (2) (k) of the ROAD TRAFFIC (TRAFFIC AND PARKING) REGULATIONS, 1997; Prohibitions on Parking; "A vehicle shall not be parked in a manner in which it will interfere with the normal flow of traffic or which obstructs or endangers other traffic."  Infringements of the act should be reported to Dublin Street Parking Services tel. no. 01 6022500 or the Gardaí as they occur.	0
j 5	7002415		Bays	WESTERN WAY (C)		mit Parking	rescind coach parking and install P&D/P	Internal	12/04/2018	Recommende d	Remove Coach Parking and install Pay & Display & Permit Parking 08.00 – 18.30 Monday – Friday, north side, from Lamp Standard 5 for 110m westwards to Lamp Standard 8. This reverses the arrangement put in place to facilitate coaches during LUAS Cross City construction.	0
	9E+07	SP_407 14	Pedestri an Facilites	EDEN QUAY (C)	Dublin 1	an	safety concerns re location of ped crossing at junction of Marlborough St- need crossing on Eastern arm of Eden Quay.		10/10/2017	Recommende d	This junction is currently being redesigned to include a pedestrian crossing across the eastern arm. This work is due to be completed later this year.	1

Page 1 of 2

6	7001442	Traffic	DRUMCO	Dublin 9	Right	from drumcondra,	Member	26/01/2018	Not	The inclusion of a filter light for the right turning movement from 1
		Lights	NDRA		Turn	turning right onto	of the		Recommende	Dorset St to Eccles St would necessitate a reduction in the
			ROAD		Filter	Eccles street.	Public		d	time
			LOWER		Light					available for other traffic movements at this junction. This would
			(NW/C)							result in increased delays and queues on Dorset St Outbound
										(which carries a large number of buses) and Eccles St both of
										which are already heavily congested at peak times and
										therefore a right
										turn filter light is not considered feasible at this time.

# To the Chairperson and Members Of the Central Area Committee

## **Environmental Services Unit Report May 2018**

#### **Litter Warden Statistics**

There were a total of 22 Fines issued by the area based Litter Wardens in the Central Area for littering offences in the period  $1^{st}$  April  $2018 - 30^{th}$  April 2018

- 133 Streets were inspected
- 446 Dumped bags were removed
- 536 Dumped bags were investigated
- 6 Dumped or wrongly presented bags were labelled with warning stickers

### **Quarterly Comparison 2018**

Month	Streets Inspected	Bags removed	Bags Investigated	Bags Stickered	Fines Issued
February	178	493	516	16	27
March	162	448	506	15	14
April	133	446	536	6	22

#### **Quarterly Comparison 2017**

Month	Streets Inspected	Bags removed	Bags Investigated	Bags Stickered	Fines Issued
February	161	440	465	59	17
March	221	574	553	35	18
April	191	532	513	41	22

#### Cumulative yearly totals as a comparison

Year	Streets Inspected	Bags removed	Bags Investigated	Bags Stickered	Fines Issued
2017	573	1546	1531	135	57
2018	473	1387	1558	37	63

#### **Litter Hotline/CRM**

In the period 1<sup>st</sup> April –30<sup>th</sup> April 2018, **268** incidents were reported via Litter Hotline/CRM for central area.

#### Incidents - Central Area Office

Group Name	Sr Type	Count of Incidents
Central Area Office	Abandoned Bicycles or Trolleys	1 🗿
	Community Clean Ups	1 🗿
	Illegal Dumping	258
	Overflowing Skips	1 🗿
	Report Dog Fouling DCC	1 🗿
	Report Graffiti	4 🔕
	Report Litter Offence	2 🚺
Grand Total		268

#### **Graffiti Removal**

Graffiti has been removed from the following areas using our Waste Management Services from  $1^{\rm st}$  April 2018 –  $30^{\rm th}$  April 2018

Seville place Dublin 1
Church Seville place Dublin 1
Eastwall Dublin 3
Eastwall Road Dublin 3
Popular Row Dublin 3
Jones Road Dublin 3
Binns Bridge Dublin 3
Mountjoy Square Dublin 1
Temple lane North Dublin 1
Mabbott lane Dublin 1

Graffiti has been removed from the following areas using our Corporate Contractor from  $1^{st}$  April 2018 –  $30^{th}$  April 2018

Sean MacDermott Street Dublin 1

Graffiti has been removed from the following areas using our Probation Services from 1<sup>st</sup> April 2018 – 30<sup>th</sup> April 2018

Railway Street Dublin 1 Church Street Dublin 1 Foley Street Dublin 1

#### **Dublin City Neighbourhood Awards 2018**

This year the Central Area Office is making an extra special effort to reach new applicants from our area.

We are also on hand to offer support to any group who are working to improve their local environment. That support could include assistance with the supply of cleaning equipment, the removal of rubbish after a community cleanup and perhaps the supply of plants and hanging basket for special projects.

Application forms and guidance notes are available from our office at Sean Mac Dermott Street Lower, by post on request or on the web at <a href="http://www.dublincity.ie/city-neighbourhood">http://www.dublincity.ie/city-neighbourhood</a>

The closing date for the receipt of completed applications is Friday 11th May 2018.

John McPartlan
Public Domain Officer

# To the Chairperson and Members Of the Central Area Committee

## **Housing Update May 2018**

#### **Donal Barron Area Housing Manager**

#### **Castleforbes Apartments**

Interviews have taken place and allocation offers to be sent out for the occupation of apartments as below:

6 1 bedrooms 16 2 bedrooms 4 3 bedrooms

#### Fitzgibbon Court

Funding has been approved to install railings outside each ground floor unit in the 3 blocks in the complex and are currently being fabricated. Work is due to commence week starting 7<sup>th</sup> May 2018.

#### **Matt Talbot Court**

Defective balcony lights have been replaced and electrical services have been requested to survey the remaining.

#### O'Brien Hall



7 of the 8 hallways/stairs, landings and banisters have been painted and works are due to be completed by end May 2018.

The vinyl flooring in all the hallways, stairs and landings are also due to replaced with new hard wearing, robust flooring. Flooring has been delivered and will be installed week starting 7<sup>th</sup> May by contractor.

#### **Croke Villas**



We continue to work with the remaining residents (in the first block) in anticipation of their transfer to their new homes. Work is continuing on the site at 2-6 Ballybough Road to deliver 7 new housing units. It is anticipated that these works will be complete in Quarter 4 2018. Foundations have been completed and construction of the 7 units continues apace.



Demolition work on the main construction site at Croke Villas has been completed and construction work is set to begin.



Demolition work on the former cottages on Sackville Avenue is now completed and the two sites cleared.

## St. Andrews Court



Demolition contractor now on site at Saint Andrews Court.

## St. Mary's Mansions






Circle has advised that "The project is progressing well. The demolition phase is almost completed and the contractor has begun new sections of works; including internal party walls etc.

The tower crane will be erected later, week ending 5<sup>th</sup> April 2018. The steel frame for the upper floors is in production, it will be installed in the coming weeks. We are currently on programme for completion in July 2019".

## Vacant site, Railway Street



Circle Voluntary Housing Association have finalised a proposed design for a new development of 38 Apartments on Railway Street.



Circle VHA appointed a design team in mid June 2017 and moved forward with design, planning, finance and construction. A topographical survey of the area has now been completed with ground works going on site Thursday 8<sup>th</sup> March but it is expected to take some time before any construction works take place.

#### **Ballybough House**

Substantial improvement works continue to be carried out to the dwelling flats in this complex and to upgrade the physical environment and improve measures to tackle anti social behaviour.

#### Upgrades included:

- New Public Lighting.
- Repairs of the stairwells and installation of new security doors/CCTV
- New playground and Amphitheatre improvements and landscaping
- Painting Programme (Railings, Balcony Trims).
- Pilot programme of converting flats (2 into one in some cases) and new fit to increase the living space within the dwelling.

Works are complete on a new door entry system and we are costing replacement doors and windows in a situation whereby additional finance was secured.

## Vacant Site at Poplar Row



Works completion expected Q3 2019.

The City Council have hoarded off the site and keys have been handed over to contractor. Improved look through Artwork similar to the Mud Island on hoarding. Contactor expected on site by end May 2018.

## Summerhill (Older persons complex)



The windows were cleaned and residents were happy with the works and walkways power washed.

CCTV system has been installed in the complex over last week.

Funding has been given, under contract of service, to plant and clean (moss and weeding) the front area of Summerhill Senior Citizens complex with works staring on Wed 8<sup>th</sup> of November 2017. This, in conjunction with the open green area at the rear of the complex, ensures the Summerhill complex maintains it fine history of award winning flower display and gardens.

#### **Brendan Behan Older Persons complex**

Funding has been approved for the upgrading and refurbishment of the community room at Brendan Behan Older Persons complex. New flooring was installed and the pool table was refurbished. The complex is also on the painting program for 2018.

## Saint Laurence O'Toole Court



The front garden area has been resurfaced with resin (on both side of railings), and the planting of flower beds and planters are completed..

The construction of ramps, at the entry point of dwellings has been completed for wheelchair access. The communal room has been fitted with a new front door.

A new security gate has been constructed at the rear of the complex to stop the access and congregation of youths to the complex.

#### **Oriel Street Older Persons units**

The front garden has been resurfaced with resin, the fascia and soffit are being fully replaced.

Works have started to have the external frontage of the 8 dwellings cleaned and thereafter painted (which includes the gable doors, front windows and the railings (front and rear).

It has been proposed to have the bedding flowers and planters made available to residents that wish to avail of such gardening assistance.

Front and back windows and doors have been painted and also railings to the front of the complex.

#### Sean Smith, Area Housing Manager

#### **Dominick Street Lower**

Detailed designs for 5-3 bed town houses, 67 apartments consisting of 5-3 bed, 50-2 bed and 12 1-bed units, a community facility and retail/commercial units with 47 car spaces at basement level on the eastern side of Dominick Street have been completed. Tender documentation is complete. Dominick Street Lower went out to full tender on the 29th April 2018

## **Constitution Hill**

An internal design team has been set up to make a submission to the Department of Housing, Planning, Community and Local Government on a recommendation for some new build and refurbishment of this complex. We expect to send the Stage 1 report the Department of Housing, Planning, Community and Local Government this month for approval. A resurfacing programme has commenced to fill in all potholes in this complex.

#### **Dorset Street & Saint Marys Terrace**

The Department, after reviewing the consultant's report, has advised that the cost of refurbishment was so close to the cost of demolition and new build that they requested that this option be further developed. The Stage 1 report is down with Department of Housing, Planning, Community and Local Government for approval of funding. Once approved, we will commence consultations with the local community and designs for Part 8 approval.

#### **Sean Foster Place**

The preferred bidder has been notified and there will be announcement within the next two weeks.

## **Dominick Court**

Upgrading of the windows and doors in this complex has now being completed. Environment clean up has also started and a painting programme in the complex has now commenced.

#### **Chancery House**

Painting programme has commenced

#### **Blessington Street**

A complete fire protection programme has commenced, these works will include upgrading emergency lighting, fire detection, and alarm systems. Repair or replacement of all fire doors, etc

#### **Dick Whelan, Area Housing Manager**

<u>O'Devaney Gardens:</u> The contract for the construction of 56 Social Housing units has been awarded and site mobilization should commence in June. There has been significant progress on detenanting and there is now only one tenant who is awaiting an offer of alternative accommodation which we hope to be in a position to make shortly.

<u>Bricins Park:</u> When certification of specified works in Phase 2 has been completed the units will be handed over for allocation. This should take place in the next fortnight. Phase 3 progressing satisfactorily.

**April 2018 stats** 

#### **ESTATE MANAGEMENT**

Housing Managers:	Sean Smith	<b>Donal Barron</b>	Dick Whelan
No of anti social complaints per	0		0
1997 act Drug related		2	
No of anti social complaints per	0		5
1997 act not Drug related		4	
No. of Complaints	8		8
		12	
Total Complaints	20	18	13
No of anti social Interviews per 1997 Act	4	4	3
		1	10
No of other interviews	7	1	10
Total interviews	11	5	13
No of requests for mediation	0	0	0
No of complaints referred to the Central Unit for action	0	0	0
	0	0	2
No of Section 20 Evictions	U	l U	

#### **Allocations**

Bands 2 & 3	4	1	0
Medical	0	1	0

Welfare	1	1	0
Homeless	1	0	0
Travellers	0	0	0
Succession	1	0	0
RAS/HAP	0	1	0

## **Senior Citizens**

Bands 2 & 3	0	1	0
Medical	0	1	0
Welfare	0	0	0
Homeless	1	0	0
Travellers	0	0	0

## Voids

Housing Managers:	Sean Smith	Donal Barron	Dick Whelan
Long Term	0		0
Maintenance		0	
Contracts	22	34	29
Capital Projects	97	21	59

## Karl Mitchell

**Assistant Area Manager** 



North East Inner City Programme Office, Dublin City Council, Central Area Office, 51-53 Sean MacDermott Street Lower, Dublin 1.

01/05/2018

# To the Chairperson and Members of the Central Area Committee

#### NORTH EAST INNER CITY PROGRAMME OFFICE REPORT

Further to last month's report on projects approved for 2018 NEIC funding, it has been confirmed that the Department of Justice & Equality will fund the second round of Garda CCTV extension. This means that the total funding approved is now €1.356M of the €2.5M 2018 RAPID funding allocated to the NEIC Initiative by the Department of Rural & Community Development. That leaves a balance of €1.144 yet to be allocated to proposals to be brought forward to the Programme Implementation Board via the four Sub-Groups. A list of all proposals funded to date is attached at Appendix 1.

The Board met on Wednesday 25<sup>th</sup> April at City Clinic (HSE Addiction Services), Amiens St. Dr. Des Crowley GP and Joanne Sexton, Psychotherapist gave a presentation to the Board on the day to day work of the Clinic and the challenges faced. Paschal Donohoe T.D., Minister for Finance and Public Expenditure & Reform attended the meeting for an update and discussion on the work of the Board.

The main updates presented by the Sub-Groups at the Board meeting were as follows:

#### **Sub-Group 1 – Tackling Crime and Drugs**

#### Fitzgibbon St. Garda Station

Following completion of the planning process required under Part 9 of Planning and Development Regulations 2001 (S.I. 600/2001) in February 2018 enabling works will commence on site in the coming weeks. The plans for the refurbished Garda Station will include a central hub for the Divisional Drugs Unit and the number of members assigned to the Unit will be increased back to optimum level.

#### **Garda resources**

An additional 40 Gardaí (35 Probationer Gardaí from the Garda College and a further 5 trained members on transfer) commenced duties in the Division on 3<sup>rd</sup> April. The new members will be deployed in high visibility patrols on specific community policing beats to counter drug dealing and intimidation.

#### **Community Policing Plan**

Further to the assignment of additional Garda resources development of a new community policing plan is now underway. The new plan will build on the current SAP (Small Area Policing) model and will take into account the actions and recommendation identified in The Mulvey Report. Submissions can be e-mailed to <a href="mailto:store\_street\_dv@garda.ie">store\_street\_dv@garda.ie</a> or posted to Chief Superintendent, An Garda Síochána, Store Street, Dublin 1 by 25<sup>th</sup> May 2018.

#### **Community Support Vehicle**

A new community support van has been purchased and fit out is expected to be completed by end May. The vehicle will be placed in selected locations around the Division to provide a

focal point for local communities and the general public to engage positively and directly with An Garda Síochána on the ground.

#### **Intimidation Seminar**

A public seminar to discuss issues associated with drugs intimidation in the area is being arranged for the end of May. The seminar will be led by the Local Drugs & Alcohol Task Force. A facilitator will be appointed to manage the event and report on its outcomes and recommendations.

### **Sub Group 2 – Employment, Training and Education**

#### **Pilot Social Employment Fund**

The recruitment process for the 30 posts X 30 hr week approved under the pilot Social Employment Fund is underway with a closing date for applications of  $4^{th}$  May and it is anticipated that recruitment will be completed by end May. The breakdown of the approved posts is as follows:

	Childcare	Youth	Elder	Environment	Total:
LYCS (Lourdes Youth & Community Services)	2	1	2	-	5
CASPr (Community After Schools Project)	8	-	-	-	8
DALC (Dublin Adult Learning Centre)	1	-	-	-	1
Larkin Centre for the Unemployed	3	-	2	1	6
North Wall CDP	2	-	-	-	2
Belvedere YC	-	4	-	-	4
ASEP	3	-	-	-	3
Sunflower Recycling (The Green Ribbon)	-	-	-	1	1
Total:	19	5	4	2	30

#### **Career LEAP (Local Employment Action Partnership)**

The Career LEAP Programme targets 18-25 year olds and aims to develop the social, emotional and cognitive skills necessary for developing career identity and work-readiness. There has been full take up of places for the next course commencing on May 21<sup>st</sup>. Participants will take up their work placement with employer mentors from 11<sup>th</sup> June to July 29<sup>th</sup>. Professor Carmel O'Sullivan, Head of School of Education at Trinity, developed the NEIC programme in conjunction with Swan Youth Service, East Wall Youth and Business in the Community Ireland (BITCI).

#### **Apprenticeships Day**

An apprenticeships Day event was held in Larkin Community College on Thursday 26<sup>th</sup> April. Five companies involved in the construction industry attended to promote apprenticeships including a QS company with a particular interest in recruiting female apprentices.

#### **Sub Group 3 – Creating an Integrated System of Social Services**

Progress is being made on delivery of Mulvey actions and a number of reports on various research projects will be available shortly.

#### Sub Group 4 - Improving the Physical Landscape

#### Public Realm Plan (incorporating the Greening Strategy)

Work of the Dublin City Council multi-disciplinary internal working group is progressing and a preliminary report will be brought to Sub-Group 4 before end Q2.

#### The Green Ribbon – 2018 Funding Proposal

A report on The Green Ribbon progress to date and costed proposal for further development and expansion of the project was considered and recommended to the next meeting of the NEIC Budget Sub-Group for approval of 2018 funding.

#### Street Art / Murals

Following approval of funding by the PIB for Phase 2 work is proceeding to engage artists via Dublin Canvas to develop concepts and costings for selected sites as well as identification of other suitable sites for community art projects to take place in 2018.

#### **Shopfront Improvement Scheme**

Following completion of pilot project in Dorset Street applications have also been approved for Talbot St. and the Scheme will now be rolled out to Amiens St. / North Strand in Q2.

#### Football Diversionary Programme - Late Night Leagues model

Final draft Heads of Agreement document has been drawn up for discussion and sign-off by FAI, An Garda Siochána and Dublin City Council. The position of Football Diversionary Programme Officer will be advertised by FAI shortly with a view to getting the Programme up and running in the summer months, subject to formal signoff of the Agreement by all parties.

#### **Sean Mac Dermott St. Swimming Pool**

Agreement in principle has been reached with Swim Ireland for use of the pool during hours that are currently closed i.e. Sat. p.m., Sunday and Monday. A detailed programming proposal with operational requirements and costings to be drawn up by Swim Ireland by mid-May for consideration by Sub-Group 4 in the first instance and recommendation to the NEIC Budget Sub-Group.

#### **NEIC Community Grants**

The closing date of 2018 NEIC Community Grants Scheme (Round 1) was 30<sup>th</sup> April 2018. 67 applications were received seeking a total of approx. €172,000 from a 2018 budget of €100,000 (total budget for 2 rounds). The assessment process will be undertaken during May with a view to making recommendations to the next meeting of the Board.

If any further information is required in relation to the above projects please contact the Programme Office directly. General information is available on <a href="https://www.neic.ie">www.neic.ie</a>

Ursula Donnellan NEIC Programme Office Tel. 222 5312 ursula.donnellan@dublincity.ie



APPENDIX 1
NEIC Initiative – 2018 Funding Proposals Approved to date (Total €2.68M)

Department of Rural & Community Development RAPID Allocation €1.356M (of €2.5M)				
Anna Liffey Drug Project ACMT Pilot Project (2017)	€100,000			
North Inner City Folklore Project	€30,000			
2018 Community & Family Events	€300,000			
NEIC Community Grants Scheme	€100,000			
Lourdes Day Care Centre Extension and alterations	€300,000			
FAI Late Night Leagues	€100,000			
Irish Rail Bridges clean up (co-fund)	€25,330			
Reader In Residence Charleville Mall Library	€75,000			
Coder DoJo Charleville Mall Library	€35,000			
Vantastic Pilot Project - Transportation for Elderly	€15,000			
Pilot Barista Training Course	€6,240			
Career Leap Course (contribution to ETB)	€24,320			
Youth Counselling	€14,000			
Community Action Network - Dialogue	€8,000			
HOPE - theraputic services	€9,000			
Street Art / Murals	€80,000			
Shopfront Improvement Scheme	€60,000			
Programme Office Activity Costs	€75,000			
Total:	€1,356,890			

Department of Justice & Equality €219K		
Garda CCTV	184,000	
Additional pedal bikes and PPE	35,000	
Total:	€219,000	

Co-funded Dept. Employment Affairs and Social Protection €500K and Dept. Public		
Expenditure & Reform €500k		
Pilot Social Employment Scheme – 30 posts	€1,000,000	

DTTAS / Sport Irl Dormant Accounts Fund Allocation €100,000	
North East Inner City Canal Adventure Programme	€25,000
Scoil Uí Chonaill – 'Cultivating Connections Programme"	€15,000
DCU Sport & Wellbeing Research and Innovation Programme	€20,000
Corporate Governance Programme	€5,000
Activation Programmes for Volunteers (New Activities and Sports Club Development)	€15,000
Trinity Access Programme - (linked to Sporting events)	
Total:	€100,000

01/05/2018

**Central Area Office** 

51/53 Sean McDermott Street

**Dublin 1** 

30th April 2018

To the Chairperson and Members of

The Central Area Committee.

**Central Area Age Friendly Report – May 2018** 

#### Over 55's Open Day

Date: 9th May 2018 between 1pm and 4.30pm Venue: The Central Library, ILAC Centre, Dublin 1

#### **Vantastic Health Route**

This service is now operational in North Inner City and East Wall since 3<sup>rd</sup> April for older persons over the age of 65. Flyers and registration forms are available for distribution.

## **Brian O'Connell**

**Administrative Office** 

**Central Area** 

#### **CENTRAL AREA COMMITTEE**

# DUBLIN CITY SPORT & WELLBEING PARTNERSHIP REPORT

8<sup>TH</sup> MAY 2018

#### Dublin Sports Fest

DCSWP's flagship event will take place during European Week of Sport (September  $23^{rd} - 30^{th}$ ). The focus will be on encouraging participation across all ages, backgrounds & abilities and, importantly, sustainability. There will also be the added bonus of the chance to showcase DCC's many sport & recreation facilities.

The festival will comprise of a week-long programme of events across many of DCC's facilities, parks and urban spaces. We will look to link with many of the sporting NGB's/sports clubs across the city and encourage them to participate in the festival by hosting open nights, taster sessions, blitzes etc...

We hope to develop a promotional pack to assist them with this. Larger clubs may have the capacity and resources to deliver bigger one-off innovative events that could feature as one of the headline attractions on our Programme of Events for the week.

We also hope to link with schools and third level institutions in addition to curating links with some corporate entities in order to deliver some fun & novel workplace wellbeing initiatives during the week (e.g. silent disco, lunchtime tai-chi, outdoor spin, tug of war, relay race, dance flashmobs etc...)

A large element of Dublin Sports Fest will involve tying in with pre-existing events such as the Great Dublin Bike Ride, Sport Ireland's Family Sportsfest in the National Sports Campus and Parkrun etc... (i.e. turning Parkrun blue for the weekend in question)

Other big ticket events proposed for the week include:

- > Tag Rugby event in Trinity College
- ➤ Liffey Odyssey event comprising of a flotilla of small craft including kayaks, canoes, rafts etc... that will go on a leisurely journey from the Garda Boat Club in Islandbridge right through the city centre to the 3 Arena run on behalf of DCSWP by Ballyfermot Outward Bounds Adventure Centre and some other partners
- Large scale 5-a-side soccer tournament the FAI propose to run this as a pilot for a similar initiative they hope to deliver as part of the Euro 2020 Legacy Programme
- Activation in Smithfield Square on Friday 28th September. Exact plans TBC possibilities include a series of free 30 minute open-air classes (aerobics, zumba etc...) for the general public or people working in the vicinity to take part in; An expo event for minority sporting NGB's to provide information and taster sessions; a special 'GAGA' event (GAGA stands for 'getting all girls active' and this would follow on from a similar programme that DCSWP Sport Officers delivered across the city in late 2017/early 2018)
- > DCSWP's Older Adult Sports Day will take place during this week

As the week of Dublin Sports Fest also coincides with *Positive Ageing Week* and *National Fitness Day (28th September)*, we will endeavour to speak to the organisers of these initiatives to see if any of their events can come under the umbrella of Dublin Sports Fest.

#### Champions Day

Our annual sports day for adults with intellectual disabilities will, for the first time, take place across two venues (one Northside & one Southside). These multi-sport taster events will take place on May  $9^{TH}$  in Sport & Fitness Ballyfermot & May  $10^{th}$  in Cabra Parkside Sports Complex.

# Go for Life Games (Older Adults)

The Go for Life Games involve three sports that can be played in singles, pairs and teams: Lobbers - adaption of Petangue and Boules

Flisk - adaption of Frisbee and Horseshoe Pitching

Scidil - adaption of Ten-Pin Bowling and Skittles

The emphasis of the Games is on participation and fun. They are played in a non-competitive way (as much as possible!) with participants encouraged to umpire their own game.

The aim of the Go for Life Games is to involve older people in recreational sport. The National Finals (June 9<sup>th</sup>) take place in DCU and are run by Age & Opportunity with the support of Local Sports Partnerships and the HSE.

In the lead-up to the National Finals, DCSWP Sport Officers work to deliver Regional Finals (Northside & Southside) in addition to an ongoing League and Friendly games. The Southside Finals take place in Sport & Fitness Ballyfermot on 23<sup>rd</sup> May and the Northside Finals take place in Cabra Parkside on 24<sup>th</sup> May.

# • Move for Health - Strength, Balance & Fitness Class for Older Adults

Are you interested in improving your *strength, balance & fitness* in a fun social environment? If so this class is for you. A qualified instructor will take you through a series of gentle exercises once a week for 10 weeks. This initiative is a collaboration between Dublin City Sport & Wellbeing Partnership and HSE Primary Care Physiotherapy Teams. For further details or to sign up please contact David Phelan at 01-2227734/087-6525001 or david.phelan6@mail.dcu.ie

Area	Venue	Start date	Days & Times
North Strand	Killarney Court Community Centre, Buckingham St. Upper	Ongoing	Every Wednesday at 2.30pm
North Inner City	Ilac Library Ilac Shopping Centre	Ongoing	Every Wednesday at 12pm

#### Get Dublin Walking

The Ierne Walking & Hiking Group meet every Tuesday morning at 11am. New members are always welcome and a different walk is mapped weekly with a monthly longer hike to a more scenic trail outside of the local area. Refreshments are provided both pre & post walk for participants. For more information contact Derek Ahern, DCSWP Sport Officer.

An additional 'Get Dublin Walking Hiking Challenge' will take place over two Thursdays (24<sup>th</sup> & 31<sup>st</sup> May). The Challenge will take participants up to the Dublin & Wicklow Mountains. A bus will leave Ballybough Community Centre at 10am on both days and the challenge is open to any members from the various *Get Dublin Walking* groups around the city (cost €3; limited places; book in advance by contacting DCSWP Sport Officer Derek Ahern).

#### Thrive

Thrive is a programme geared towards engaging people with mental health difficulties. This can range from people who suffer with anxiety or depression right through to people who may have suffered an acquired brain injury and need assistance in re-integrating into their communities from a personal independence, social & general wellbeing viewpoint.

Thrive programmes currently taking place in the Central Area include:

What: Yoga

Who: **HSE Mental Health Referrals**, **mixed gender** Where: Ballybough Sports & Community Centre

Dates: Ongoing, every Thursday

Time: 12pm - 1pm

What: Sports & Fitness

Who: Adult Mental Health Group

Where: Ballybough Sports & Community Centre

Dates: Ongoing, every Friday

Time: 12pm - 1pm

### Champions

This general fitness programme is aimed at adults with intellectual disabilities and is run in partnership with St. Michael's House. It is ongoing every Friday at 10am in Aughrim Street Sports Hall.

#### Youth Fit

This programme is a multi sport after-school programme for young people in the area aged 10 years and over. It is run in conjunction with Ballybough Youth Service and is ongoing during each current school term. The venue is Ballybough Community Centre and the programme runs every Friday from 3pm – 4pm.

• Dublin City Sport & Wellbeing Partnership, in conjunction with Athletics Ireland, are rolling out a **free 10-week 'Fit4Class' National Programme** in primary schools across the city.

Fit4Class introduces primary school children (Junior Infants  $-4^{th}$  class) to athletics in a fun, engaging and non-competitive environment. It focuses on the use of games to develop fitness whilst enhancing agility, balance and co-ordination, all fundamental to longer term physical athletic development. Fit4Class rewards students for participating and having fun.

As part of the programme the participating schools will receive Fit4Class equipment bags and coaching manuals that guide teachers week by week through the programme. All participants are also rewarded with a certificate upon completion.

Stanhope St. Primary School, St. Gabriel's NS & Presentation Primary, George's Hill are just some of the schools from the Central Area taking part.

#### <u>General</u>

• What: **NEIC Box-Fit** (an enjoyable boxing based fitness class instructed by local Irish Elite Boxing

Champion, Emmet Brennan)

Who: Open to everyone at all levels of fitness Where: Ballybough Community Centre

When: Ongoing every Saturday at 10.30am throughout May & June

Cost: Free

• What: Primary School Swimming Lessons

Who: Schools in the Central Area Where: Sean Mc Dermot Street Pool When: Ongoing every Thursday

Time: 10am

Partner(s): Swim Ireland

• What: Just Ask Project (Fitness & Health Programme)

Who: Inner City Youths (aged 12 – 16)
Where: Dominick Street Recreation Centre

When: Tuesdays Time: 6pm – 7.30pm

• What: **Healthy Boxing Bodies** (Fitness through boxing style exercise)

Who: Open to anyone aged 45+ Where: Aughrim Street Sports Centre

When: Tuesdays

Time: 7.30pm – 8.30pm

• What: Recovery Through Sport

Who: Adults with addiction issues

Where: Aughrim Street When: Wednesdays

Time: 11am

Partner(s): Chrysalis Project

• What: After School Activity Drop-In

Who: Young People at Primary School Level Where: Dominick Street Recreation Centre

When: Ongoing every Wednesday

Time: 3.30pm

Partner(s): Just Ask Project

• What: After Schools Programme

Who: Young People from Ballybough Youth Service

Where: Ballybough Community Centre

When: Ongoing every Friday

Time: 3pm - 4pm

• What: **Health Promotion Day** 

Who: Aimed at Over 55'S Where: ILAC Centre

When: Wednesday, May 9<sup>TH</sup>

Time: 1pm - 4pm

• The local DCSWP Sport Officer is working with a group from **Bradóg Regional Youth Service** (Dublin 1) to deliver fitness & endurance training every Monday evening in the Phoenix Park with the goal of bringing the group along to participate in the *Hell & Back* event in June.

# FAI/DCSWP Football Development Officer's Update

- A new **Football for All** Programme will commence in Ballybough Community Centre on Thursday May 17<sup>th</sup> at 10am in conjunction with the Central Remedial Clinic.
- Walking Football for older adults takes place every Tuesday from 11am 12.30pm in Cabra Parkside Community Sports Complex, catering for a number of participants from the Central Area
- The **Noel O'Reilly League** continues every Wednesday afternoon from 4pm 6pm in St. Laurence O'Toole Recreation Centre. The league features 6 youth groups from the North East Inner City area.
- **Social Inclusion Sessions**, where foreign nationals are encouraged to come and play football alongside locals, take place on Monday & Tuesday afternoons in Ballybough Community Centre.
- The **Late Night League** series returns for a run of several weeks over the April/May period. This diversion programme for youth at risk is a partnership between the FAI, DCC & An Garda Síochána. Games take place on Friday evenings in Ballybough Community Centre.
- **Drop in Futsal** continues every Tuesday from 3.30pm to 5pm in Aughrim Street Sports Centre for boys & girls aged 6 9 years from the local area and beyond
- A **Football Scholarship Programme** for students from Larkin College takes place every Tuesday & Thursday morning on site.
- Coach Education: PDP1 Coach Education Course to take place in St. Laurence O'Toole Recreation Centre this month for coaches from the North East Inner City (exact date tbc please contact FAI/DCSWP Development Officer Ian Hill for more details).

A further PDP1 Coaching Course will be delivered to TY Students in St. Paul's Secondary School, Brunswick Street, on Monday 28<sup>th</sup> May.

# Boxing

The *Startbox* Initiative, a partnership between the IABA and Dublin City Sport & Wellbeing Partnership, represents an ideal way for young people (10 – 17 years) to first engage with amateur boxing, Ireland's most successful Olympic sport. It is delivered by our 5 dedicated IABA/DCSWP Development Officers via local schools (primary & TY level) in communities across the Dublin City area. Approx 2,000 young people take part each year.

The Programme is structured into Bronze (non contact), Silver and Gold phases. The first two phases focus on general strength & fitness, method and technique. The Gold phase introduces an element of contact to those participants who have displayed a particular talent & enthusiasm for the sport.

For more information on which schools in the Central Area our IABA/DCSWP Development Officer is linking in with, please contact Paul Quinn directly. Contact details can be found at the foot of this report.

### **Rowing Development officer Report**

#### • Get Going ... Get Rowing - General

This initiative, jointly supported by DCSWP, Sport Ireland, Healthy Ireland, Active School Flag & Trinity College, has been successfully rolled out for a number of years by Rowing Ireland's Leinster Women's Development Officer, Michelle Carpenter. This is a 4/6 week school's programme for girls (second level). Rowing Ireland provide rowing machines and a community coach to the schools.

A Transition Year Programme compliments the above by giving students the opportunity to get on the first step of the coaching ladder and enabling them to be involved in a youth leadership role, working in a fun and interactive environment with younger students who will be taught values such as fair play, respect, dignity etc...

#### • 2017/2018 Review

So, we take stock of the *Get Going...Get Rowing* programme a few weeks from the end of what has been a bumper academic year in terms of introducing rowing to new schools and students.

We held our biggest ever #Blitzit event in Dublin City on Friday 10<sup>th</sup> November with over 900 students attending the third annual competition in Trinity College Dublin. We also had our #Blitzit *Splash and Dash* on the water in Grand Canal Dock on Friday 20<sup>th</sup> April 2018 which was a tremendous success. The sun shone, the weather stayed dry and we had 57 crews from our Dublin schools taking part, in addition to our partners who contested the partner's race. This event is the culmination of the indoor coaching and on-the-water sessions provided by the programme.

The *Get Going ... Get Rowing* programme will be complimented by Summer Camps for those students who wish to take their introduction to rowing to the next level and create a pathway to sport and physical activity for life.

Dublin City schools on board or in the process of coming on board for 2018/2019 are as follows:

St. Dominic's Cabra
Dominican College, Griffith Ave
Presentation, Terenure
Our Ladies, Terenure
St. Mary's Glasnevin
Mercy School Goldenbridge Avenue
High School, Rathgar

Colaiste Bride, Clondalkin
Kings Hospital, Palmerstown
Larkin College
Marino College
Maryfield College, Sion Hill
Caritas College, Ballyfermot
Kylemore College, Ballyfermot\*
Margaret Aylward Community College, Whitehall\*
Rosary College, Crumlin\*
Scoil Chaitríona, Glasnevin\*
Holy Faith, Clontarf\*
Sutton Park, Sutton
Trinity Comprehensive, Ballymun\*
Our Lady of Mercy College, Beaumont\*

# **Rugby Development Officer Update**

- After the success of the Women's Rugby World Cup last year, the local Leinster Rugby/DCSWP
  Development Officer is currently delivering both tag & contact rugby sessions in a number of
  girls and boys schools throughout the North Central & Central Areas, while encouraging anyone
  who shows enthusiasm/talent for the sport to join their local club.
- The local Leinster Rugby/DCSWP Development Officer has arranged a Girl's Tag Rugby Event for all schools participating in the 'Metro Programme' in Donnybrook Stadium on 9<sup>th</sup> May.

### **Cricket Development Officer Update**

• We will be hosting a 'North Inner City Girl's Cricket Blitz' for the following schools (date tbc):

Larkin Community College Mount Carmel Girls Secondary School Stanhope Street Girls Secondary School

- Sessions will also take place in Ardscoil Rís Boys Secondary School (Mondays 4pm 5.30pm).
   They are taking part in the Secondary Schools Cup where we will be assisting them on game days.
- Our Leprechaun Cup (Primary Schools Competition) will be on during this period where schools play games on a weekly basis.

<sup>\*</sup>schools new to the programme this academic year

# **Contact details**

Antonia Martin, DCSWP Programmes & Services Development Manager:

antonia.martin@dublincity.ie

Alan Morrin, Acting Senior Staff Officer, DCSWP: alan.morrin@dublincity.ie

Mitch Whitty, Sports Officer: <a href="mailto:mitch.whitty@dublincity.ie">mitch.whitty@dublincity.ie</a>
Derek Ahern, Sports Officer: <a href="mailto:derek.ahern@dublincity.ie">derek.ahern@dublincity.ie</a>
John Sweeney, Sports Officer: <a href="mailto:john.sweeney@dublincity.ie">john.sweeney@dublincity.ie</a>

Darragh Cunningham, Ballybough Centre Manager: <a href="mailto:treacy.byrne@dublincity.ie">treacy.byrne@dublincity.ie</a>

Ian Hill, Soccer: ian.hill@fai.ie

Tommy Carberry, Soccer: <a href="mailto:tommy.carberry@fai.ie">tommy.carberry@fai.ie</a>
Paul Quinn, Boxing: <a href="mailto:paulquinn999@gmail.com">paulquinn999@gmail.com</a>

Fintan McAllister, Cricket: <a href="mailto:fintan.mcallister@cricketleinster.ie">fintan.mcallister@cricketleinster.ie</a>
Stephen Maher, Rugby: <a href="mailto:stephen.maher@leinsterrugby.ie">stephen.maher@leinsterrugby.ie</a>

# Report by:

Alan Morrin

**Central Area Office** 

51/53 Sean McDermott Street

**Dublin 1** 

30th April 2018

To the Chairperson and Members of

The Central Area Committee.

# GDA Report – May Area Committee

A new Central Quad and East Quad is being built on the GDA site. The Central Quad will accommodate academic activities and facilities required for a total of ten schools from the College of Sciences & Health, College of Engineering & Built Environment and the College of Arts & Tourism. The East Quad will accommodate the majority of academic activities and facilities required for the College of Arts & Tourism which currently consists of six schools, four of which will be accommodated within the East Quad building. The development will span 52,000m2, creating 1600 construction jobs over the lifetime of the project.

The contract for the provision of these buildings has been entered into with Eriugena consortium, which includes Macquarie Capital Group Ltd., Irish Construction Company John Sisk & Son (Holdings) Ltd., FCC Construction (Ireland) Ltd. and Sodexo Ireland Ltd. The National Development Finance Agency (NDFA), which was responsible for the procurement of the project on behalf of the Department of Education and Skills, will also monitor the construction phase.

Brian O'Connell
Administrative Officer

**Central Area** 

### List of Motions 8<sup>th</sup> May, 2018

#### Motion in the name of Councillor Ciaran Cuffe (deferred from April meeting)

That the City Architect prepare plans for the construction of a mixed-use development of housing over retail on the Council owned site at the corner of Ryder's Row and Capel Street.

#### Motion in the name of Councillor Ciaran Cuffe

That the new road beside the 3Arena be named Molly Nugent Road after the Nugent family who lived at Seaview House, positioned at the junction of Seaview Avenue and East Wall, and whose portrait was sketched by Countess Markievicz.

#### Motion in the name of Councillor Christy Burke

That the Central Area Committee calls on the Revenue Commissioners/Tax Office to open late, maybe Thursday night, to allow workers who pay taxes, who are unable to take time off work Monday to Friday, to call into the tax office to put their tax affairs in order.

#### Motion in the name of Councillor Nial Ring

That the Members of this Committee fully support the following proposals for the celebration of the centenary of the sitting of First Dáil on 21st January 1919, as put forward by The First Dáil Commemoration Committee of the 1916-1921 Club. The proposal/recommendations include the following:

- That the Irish language as First Language of the State should have prominence as was the case in 1919.
- The Centenary Year should feature Debate/Discussions on "the Dáil then the Dáil today", on leading figures of the time and to include discussion on the role of the 1916 women in the suffrage movement, the 1918 General Election and the First Dáil.
- The Centenary Programme should include a photographic record, film archive display and exhibition of copy historic documents such as The Declaration of Independence, Message to the Free Nations of The World and The Democratic Programme of The First Dáil.
- A large photo of the members of The First Dáil should be displayed outside The Mansion House and Leinster House during Centenary Year.
- Recognising that the national broadcaster, RTE, will have a central role to play it is recommended that TV and Radio Programmes should be centred on three themes: Election 1918, The First Dáil and the commencement of the War of independence.
- The significance of the First Dáil should be brought to schools nationwide in a similar way in which the 1916 Easter Rising became a focal point for schoolchildren. A presentation to schools of copies of the historic documents of the time (i.e. The Declaration of Independence, Message to the Free Nations of The World and The Democratic Programme of The First Dáil) should be considered.
- Finally, the importance of this occasion warrants the announcement of a National holiday, 'Independence Day' on 21st January 2019 to appropriately mark the Centenary of the sitting of the First Dáil, as recently proposed in Seanad Éireann.

#### Motion in the name of Councillor Nial Ring

That this Committee, having regard to the deferral of Report No. 79/2018 at the April City Council meeting (Proposed Public Realm Improvement Works to Cathedral Street and Sackville Place, Dublin 1, Report No. 79/2018), agrees that, given the issues raised by disabled and visually impaired persons are not to be properly addressed and/or agreed with their representative bodies, the Report will not be supported by the members if resubmitted to either the CAC or full City Council.

Furthermore, this Committee notes that while the report accepts "that the absence of a height delineation can result in confusion and disorientation" the solution proposed is that "differentiation in the colour of the paving can be considered", implying that either blind people or guide dogs can recognise and differentiate between colours!